VTA's Milpitas Transit Center

River Oaks Neighborhood Association

April 3, 2019





Agenda

- 1. VTA's BART Silicon Valley Project
- 2. Your Neighborhood: The Milpitas Transit Center
- 3. From Milpitas, Where Can You Go?
- 4. Questions & Answers



What is VTA?

Solutions that move you





















ACT COURS



VTA-BART Partnership





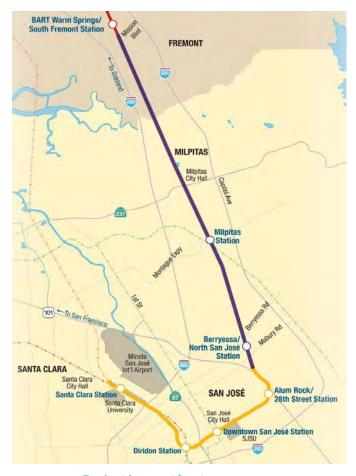
- Funds project
- Designs and builds it
- Pays BART to operate
- Owns facilities & land

- Operates service
- Maintains tracks, trains,
 & facilities



BART Silicon Valley Phase I & II Extension

	Phase I	Phase II
Number of Stations	2	4
Name of Stations	1) Milpitas; 2) Berryessa / North San José	1) Alum Rock/28 th St; 2) Downtown San Jose; 3) Diridon; 4) Santa Clara
Length	10 miles	6 miles
Opening	2019 (anticipated)	2026 (estimated)





Solutions that move you

The New Milpitas Transit Center

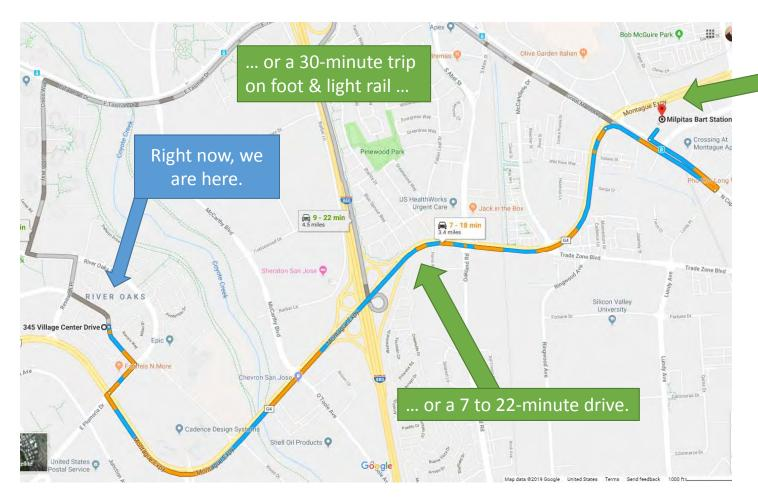




Milpitas Transit Center - Location







Getting There

The closest entrance to the Milpitas Transit Center is here.

It is 3.4 miles away. A 20-minute bike ride ...









Bike Storage

Bus-only Lane

Commercial Retail

Drop off/Pick up

Electric Vehicle Charging

Employer Shuttles

Food Truck Spaces

Future Development Site

Parking

Pedestrian Bridge

Rideshare/Taxis

Transit Center Entry/Exit

VTA Bus Transit Center

VTA Milpitas Light Rail Station



Bike Lane & Bus-only Lane





VTA Light Rail

Pedestrian Bridge









- Parking <u>Garage</u> 1,200 spaces
- Surface Parking <u>Lot</u> 450 spaces
- No reserved spots
- Cost:
 - Daily = \$3
 - Monthly = \$50
 - Long-term = \$7 per day
- Payment:
 - o Online
 - Smartphone App
 - o On-site



VTA Buses



Milpitas Transit Center - Features

Lines:

- 20 Mission College, Santa Clara Square & Downtown Sunnyvale
- 44 Tasman, McCandless & McCarthy Ranch
- 47 Park Victoria, Calaveras, Main St & McCarthy Ranch
- 60 SJC, Santa Clara Caltrain, Valley Fair & Downtown Campbell
- 66 SJSU, Monterey Rd & Kaiser SJ
- **70** Morrill, Hostetter, Flickinger & Berryessa TC (BART)
- 71 Landess, Piedmont, White, Eastridge TC & Capitol Station
- 77 Lundy, King, Berryessa TC & Eastridge TC
- Express 104 Stanford Research Park
- AC Transit 217 Warm Springs Blvd, Mission Blvd & Fremont BART



Bike Storage



Bike Parking





Retail Space

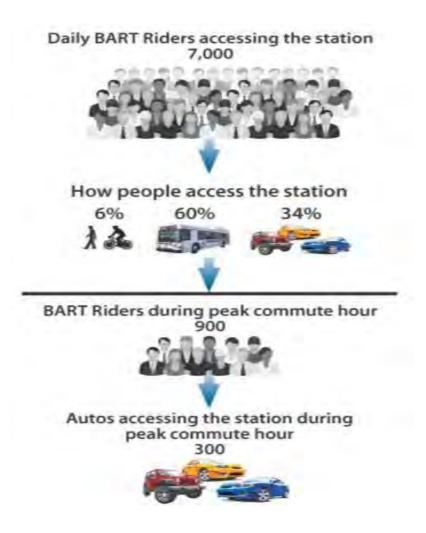


Food truck Space





BART Riders at Milpitas

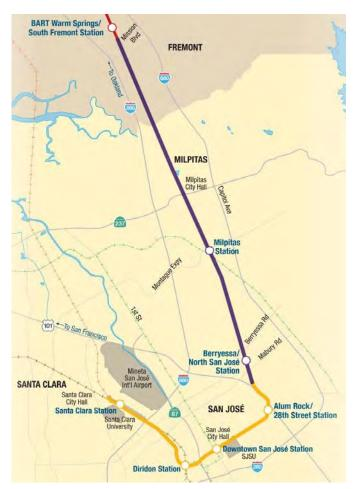




From BART at Milpitas, Where Can You Go?







Connecting to BART





Warm Springs to Embarcadero

Clipper \$6.75

BART Blue Ticket \$7.25

Senior/Disabled Clipper \$2.50

Youth Clipper \$3.35

Getting Around on BART

FUFL SAVINGS CALCULATOR



Calculate your FUEL SAVINGS using public transportation

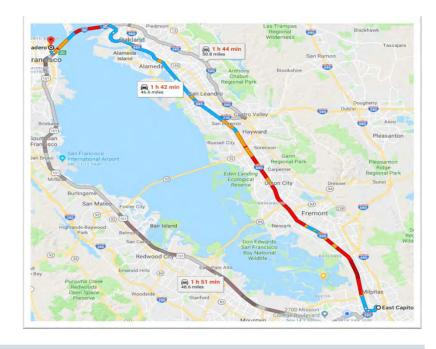
If you can live with one less vehicle in your household,	\$ 7,604.0
YOU SAVE Your total savings	\$ 2,028.0
Your yearly cost of commuting by public transportation	\$ 3,840.0
TOTALS Your yearly cost of commuting by car	\$ 5,868.0

BART Trains will run approx. every 7.5 minutes = 8 per hour



Travel Times from Milpitas→ **SF (Embarcardero)**





BART on weekday evening commute = 60 minutes

Car on 880 on weekday evening commute = average of 89 mins



QUESTIONS & ANSWERS



Want to talk more about BART Silicon Valley or the Milpitas Transit Center?

Contact VTA's Public Engagement Staff

Phone: (408) 321-7575 Email: VTAbart@vta.org

