# VTA's BART Silicon Valley Phase II Extension Project

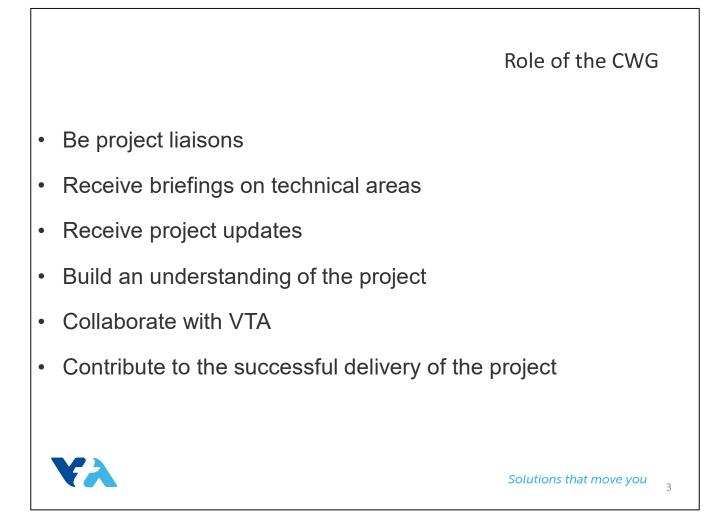
Santa Clara Community Working Group November 15, 2018



# Agenda

- Follow-up Items
- Phase II Update
- Construction Education and Outreach Plan
- Real Estate Planning Process
- Diridon Integrated Station Concept Plan
- Transit Oriented Development Strategy & Access Planning Studies Update
- Next Steps





Your Role as a CWG Member

- Attend CWG meetings
  - Bring your own binder (BYOB)
- Be honest
- Provide feedback
- Get informed
- Disseminate accurate information
- Act as conduits for information to community at large



4

Role
Facilitator
Primary Outreach Contact
Phase II Planning Manager
Technical Lead
City of San Jose – Planning Liaison
City of San Jose – DOT Liaison
City of Santa Clara – Planning Liaison



Solutions that move you 5

#### **Upcoming Meetings**

#### New CWG Dates

(http://www.vta.org/bart/upcomingmeetings)

- February 7, 2019, 4:00 6:00 PM
- April 18, 2019, 4:00 5:30 PM
- June 13, 2019, 4:00 6:00 PM
- September 12, 2019, 4:00 6:00 PM
- November 14, 2019, 4:00 6:00 PM

#### **VTA Board of Directors**

(http://www.vta.org/get-involved/board-of-directors)

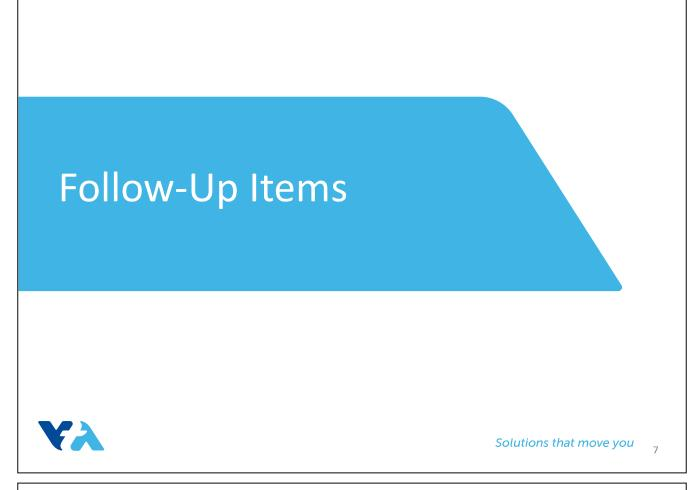
- December 6, 2018 5:30 PM
- January 3, 2019 5:30 PM

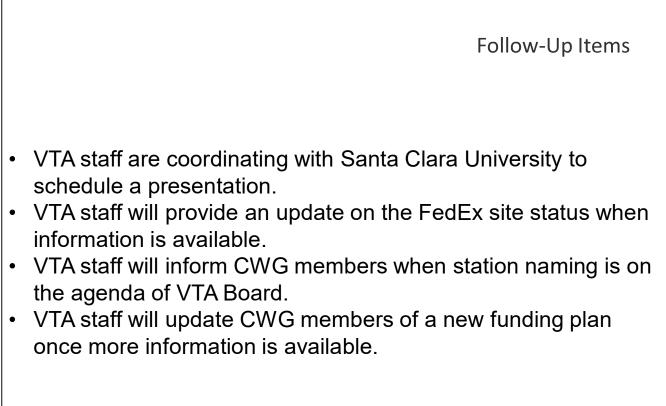
#### **Diridon Station Joint Policy Advisory Board**

(http://www.vta.org/get-involved/policy-advisory-board/diridon-station-joint-policy-advisory-board)

December 2018 or January 2019









8

Follow-Up Items

- September CWG meeting notes included an update on the R3 lawsuit.
- E Taylor Street has been fixed on all maps.
- September CWG meeting notes contained link to intake form (<u>www.vta.org/phase2info</u>).
- September CWG meeting notes contained links to fact sheets.



Solutions that move you 9

## **Phase II Update**

Jill Gibson, VTA Mark Ramsey, VTA



	Phase II Update	7
<ul> <li>Project Funding Updates</li> </ul>		
FTA Process		
<ul> <li>On-Going Activities</li> </ul>		
<ul> <li>Field Investigations</li> </ul>		
¥λ	Solutions that move you	11

		Project Funding Updates		
•	М	easure B		
	0	State Court of Appeals upheld VTA's Measure B on 10/18/2018		
	0	Plaintiff-Appellant filed a rehearing Nov.1 for the California Supreme Court to review the ruling		
•	Prop 6/TIRCP funding			
	0	Did not pass last week		
	0	\$750 million TIRCP funding committed		
•	• RM3			
	0	Bay Area Toll Authority's counsel filed a motion to dismiss Howard Jarvis Taxpayers Association's suit on 10/10/2018		
	0	Decision on the motion expected mid-November to mid-December		

Г

## FTA Process – Expedited Project Delivery (EPD) Review

EPD is a FTA pilot program within the Capital Investment Grant (CIG) Program. To be considered for the pilot program, the project must

- Use public-private partnerships (P3)
- Be planned, operated, and maintained by an existing public transit provider
- Have a Federal share not exceeding 25% of its costs

Sponsors will have

- · Recently and successfully completed a fixed guideway project
- · Achieved budget, cost, and ridership outcomes
- · Staff expertise and other resources to implement new project
- To demonstrate project's capabilities in application



Solutions that move you 13

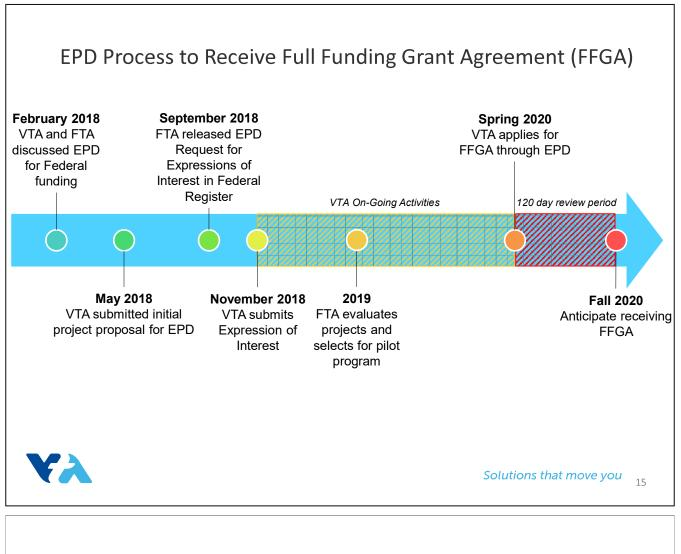
- Requires an expedited technical capacity review by FTA
- Opportunities for Public-Private Partnership (P3)
- Seeks increased innovation
- Opportunity to seek use of Value Capture



Why is EPD a Good Fit?

Notice for Request for Expressions of Interest in FTA's Federal Register.





Next Steps for EPD Application Submittal

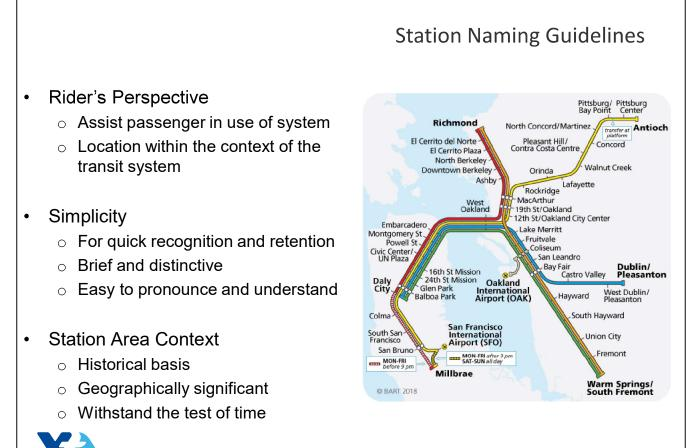
- FTA evaluates projects and selects pilot program participants
- VTA advances engineering and updates project cost and schedule estimates
- VTA continues identifying P3 opportunities, implementation strategies, policies, and funding and phasing plans
- VTA submits formal EPD application in spring 2020

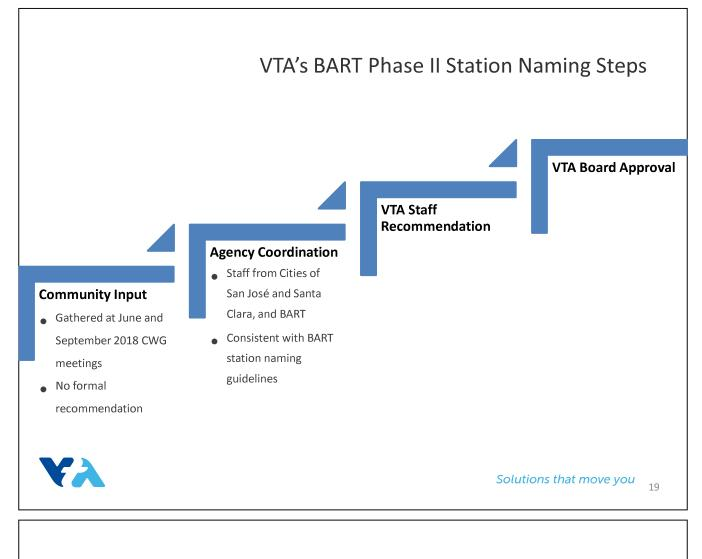
**On-Going Activities** 

- VTA Board will award the general engineering consultant (GEC) contract at the January 2019 board meeting
- · Coordinating with San José and Santa Clara Planning
- Planning for 3<sup>rd</sup> Party Agreements
- Right-of-Way Engineering and Real Estate Planning
- Developing Design Parameters & Criteria in Coordination with BART in advance of the General Engineering Consultant (GEC)



Solutions that move you 17

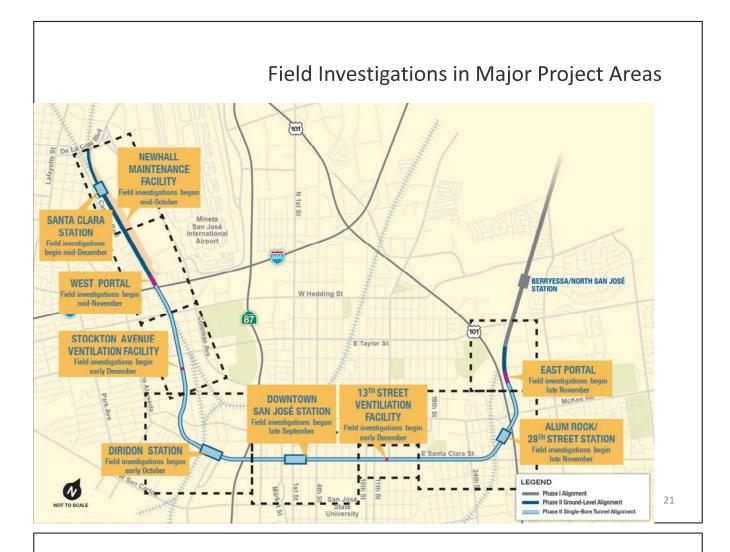




### **Station Naming Status**

- Santa Clara Station
  - No proposed name change to be consistent with Caltrain station
- Diridon Station
  - No proposed name change to be consistent with Caltrain station
  - Future renaming opportunity through intermodal planning with agency partners
- Downtown San José Station
  - Will revisit renaming after the station design is refined in late 2019/early 2020
- Alum Rock/28<sup>th</sup> Street Station
  - Moving forward with proposed name change



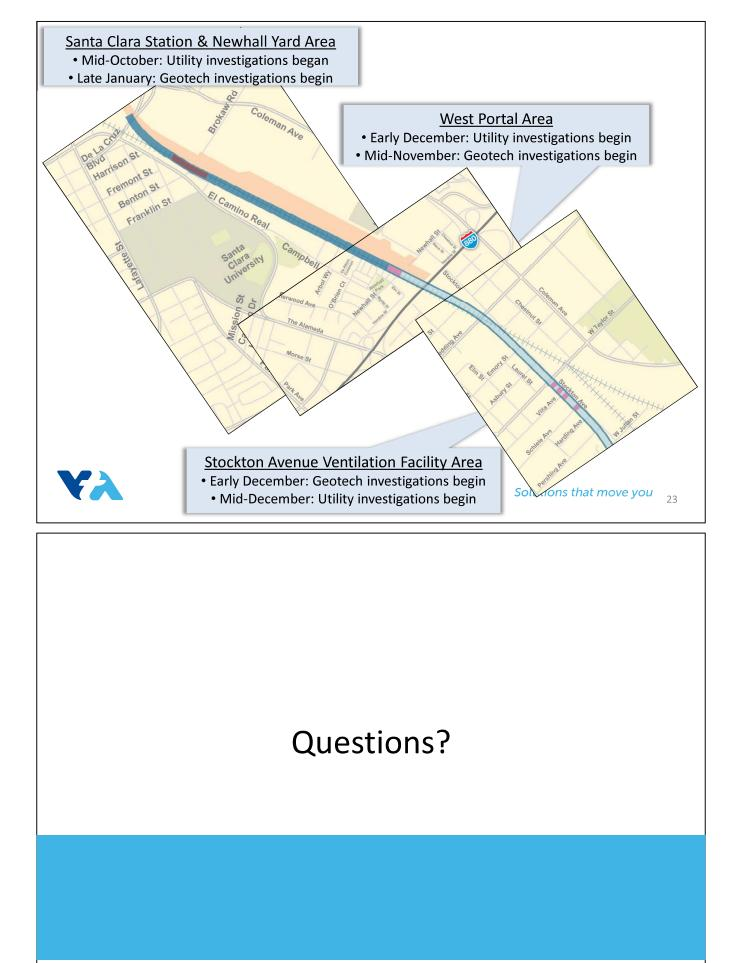


### **Field Investigations**













### Gretchen Baisa, VTA



Stakeholder Outreach

- Door to door outreach
- Targeted stakeholder outreach
- · Community meetings attended:
  - o San José Downtown Association
  - o Delmas Park Neighborhood Association
  - o Shasta Hanchett Park Neighborhood Association
  - o East Santa Clara Street Business Association
  - o District 6 Leadership Group
  - District 3 Downtown Construction Open House



**Field Work Outreach** 

### CWG Member Communication Survey

What format do you use to send information to your stakeholders?

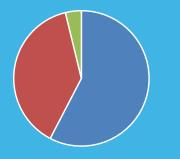
- Email Newsletter 62.7%
- Presentations at Meetings 61.5%
- Facebook 50%
- Twitter 23.1%
- Print Newsletter 15.4%
- LinkedIn 7.7%
- NextDoor 7.7%

How often do you communicate with the group that you represent at the CWG?

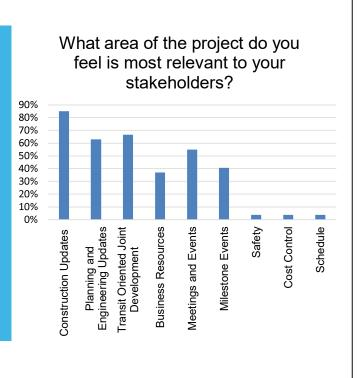


#### **Keeping Stakeholders Informed**

How often are you willing, or do you currently, transmit information to your stakeholders about VTA's BART Phase II project?



As Needed Monthly Biweekly





# **Questions and Feedback**



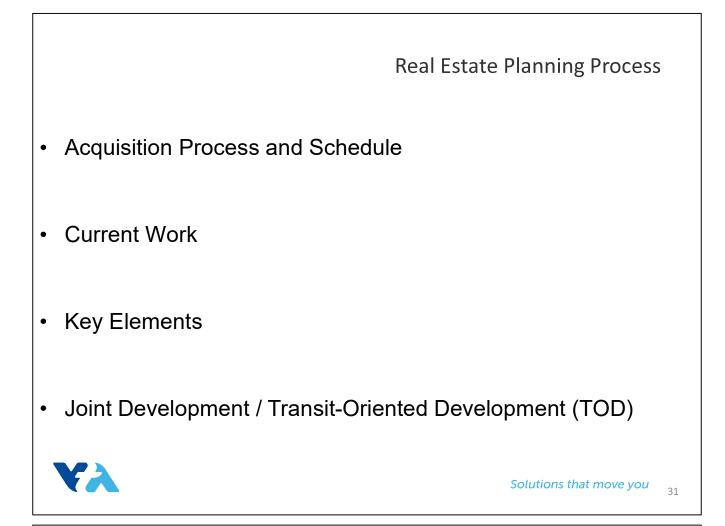
Solutions that move you 29

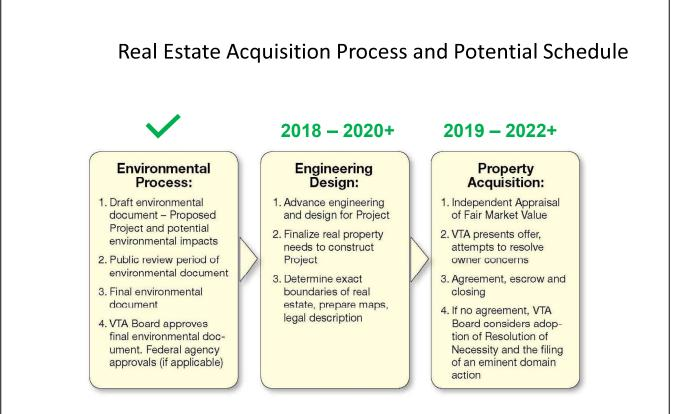
# **Real Estate Planning Process**

Ron Golem, VTA

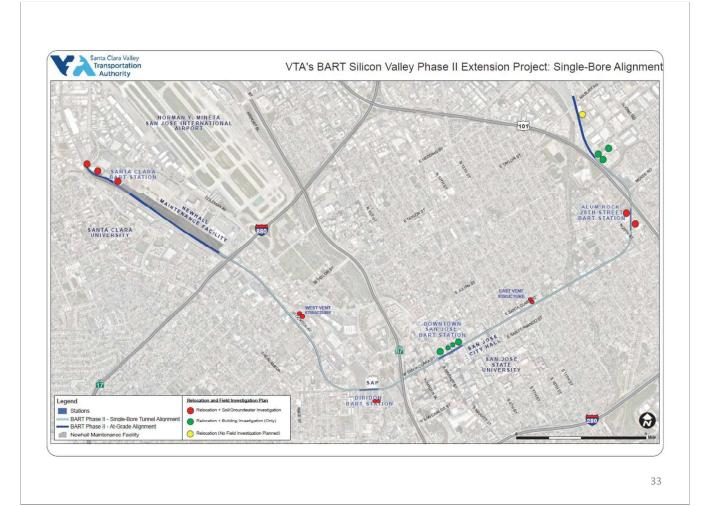


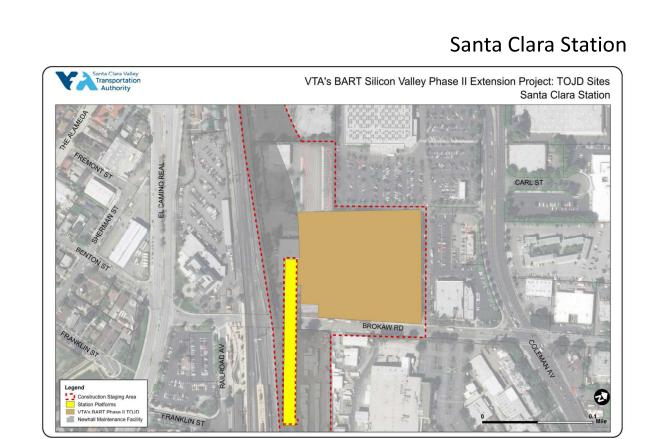
30



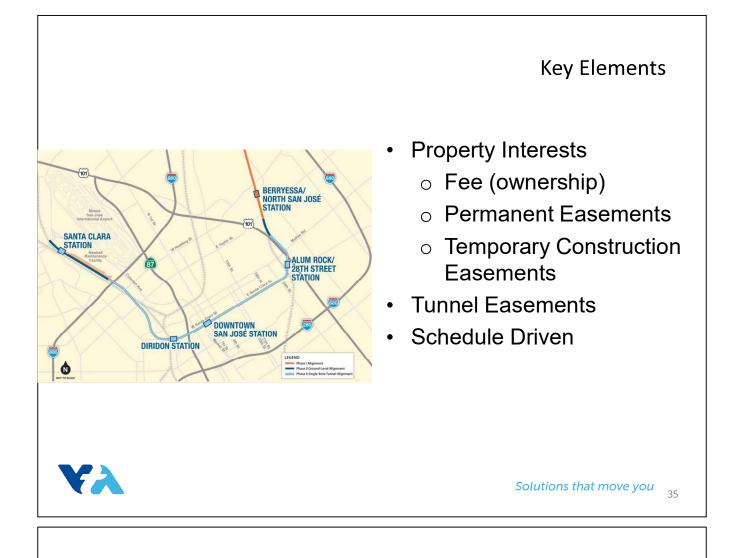












### Joint Development: Transit-Oriented Development

- Construction Staging Areas: future sites for Joint Development (TOD)
- Start with adopted City plans
- Community engagement throughout
- Framework: VTA Board-Adopted
   Joint Development Policy
- Employment, mixed-use, destinations





# **Questions?**

Ron Golem Deputy Director, Real Estate & Joint Development 408.321.5791 ron.golem@vta.org



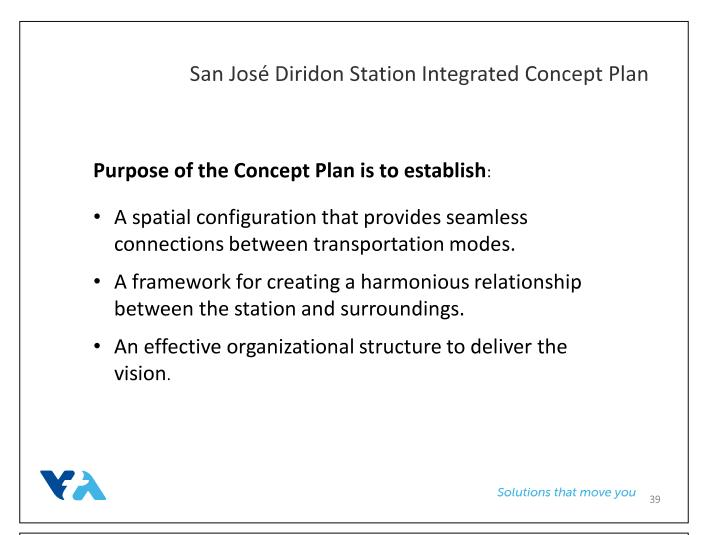


37

# San José Diridon Station Integrated Concept Plan

**Dennis Kearney, VTA** 





San José Diridon Station Integrated Concept Plan

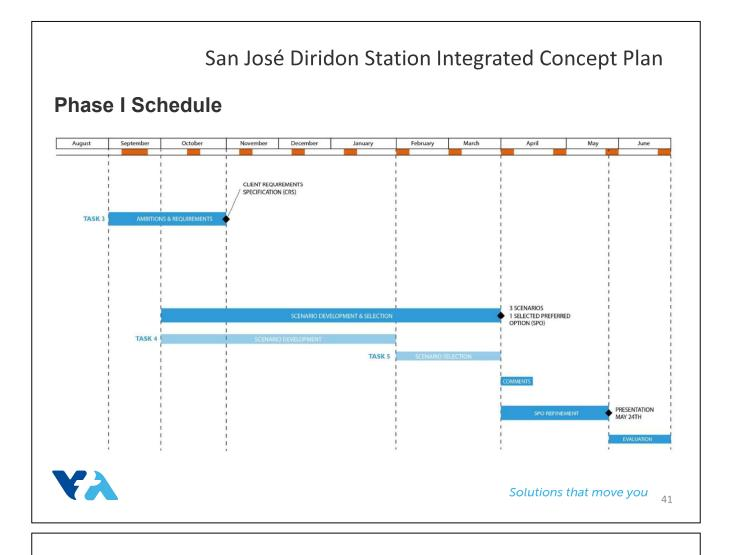
## **Project Kickoff: September 2018**

## Phase I (10 months)

- Partner Agencies Ambitions & Requirements
- Technical Partner Workshops
- Develop Conceptual Scenarios
- Evaluation of Conceptual Scenarios
- Identify Single Preferred Option (SPO)
- SPO Refinement and Final Evaluation







San José Diridon Station Integrated Concept Plan

### **Proposed Engagement Activities**

- Community Meetings
- Stakeholder Presentations
- Interviews with Community Leaders
- Outreach to Transit Riders
- Pop-up Booths at/near Diridon Station
- Online/Mobile Feedback Tools
- Advisory Group Meeting (SAAG)
- Policy Body Meetings



### San José Diridon Station Integrated Concept Plan

## Next Steps

- Joint Policy Advisory Board Dec 2018 or Jan 2019
- Narrow 3 Concept Scenarios to a Single Preferred Option April 2019
- Public Engagement Consulting the Community Ongoing
- Project Update at February 2019 CWGs




Solutions that move you 43

### San José Diridon Station Integrated Concept Plan

- <u>Video of the SAAG meeting on October 18, 2018</u> including a 30minute background presentation on the Concept Plan beginning at 2:00
- Draft Outreach Strategy for the Diridon Integrated Station Concept Plan
- <u>Diridon Station Area Civic Engagement Report</u> (October 2018) See the Desired Outcomes for Transportation, Design, Parking, and Environmental Sustainability
- <u>SJSU Preliminary Community Assessment of the Diridon Station Area</u> (October 2018)
- For questions, comments, or to request a Presentation to your organization contact Lori Severino at: <u>lori.severino@sanjoseca.gov</u>





# **Transit Oriented Development Strategy** & Access Planning Studies Update

Adriano Rothschild, VTA

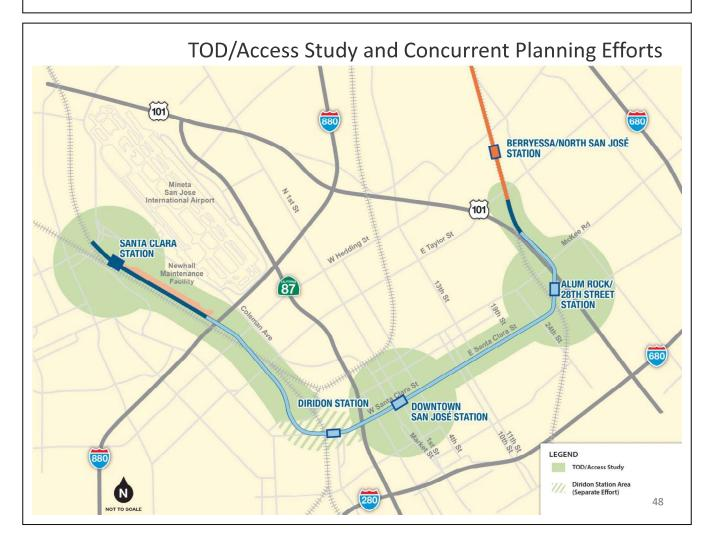


**TOD Strategy and Access Planning Studies** 

- The TOD/Access Study includes an Access Planning Component
- These are strategies to facilitate access between future TOD and VTA's BART Stations
  - Identify needs for current and future access needs
  - Allow for funding strategy to include future access needs
  - Reserve corridors as priority access routes to stations
- The City of Santa Clara's Downtown Precise Plan study area is included in VTA's TOD Strategy/Access Study study area



Solutions that move you



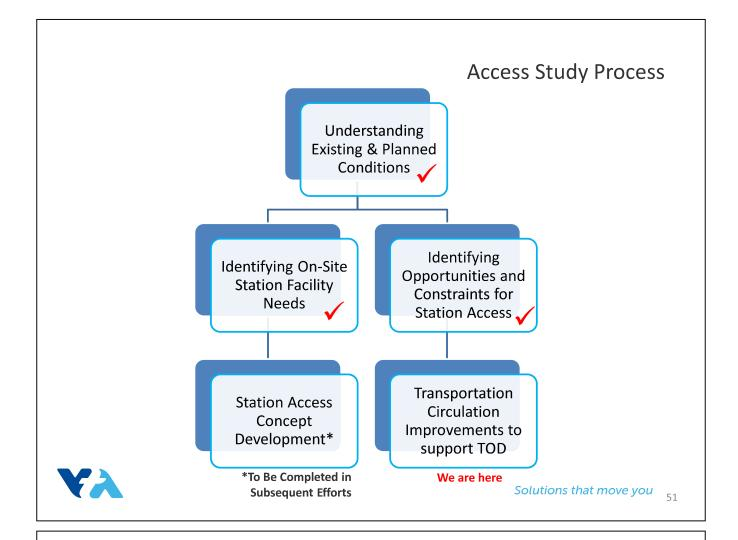


Tyler Wacker, Kimley-Horn



Access Study Objectives
<ul> <li>Identify transportation improvements, guidelines, and policies to support and encourage TOD in and around the station areas</li> </ul>
<ul> <li>Provide for station access that promotes ridership, supports a cohesive transportation network, and integrates with surrounding neighborhoods</li> </ul>





### **Review of Key Guiding Policies/Documents**

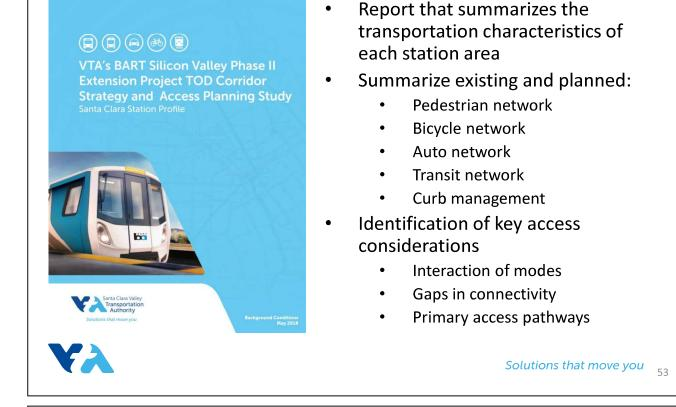
- **BART Multimodal Access Design Guidelines**
- **BART Station Access Policy**
- Vision Zero San José
- San José Complete Streets Guidelines
- **Envision 2040 General Plan**
- Santa Clara General Plan
- Santa Clara Station Area Plan
- **VTA Complete Streets Policy**
- VTA Countywide Bike Plan
- VTA Pedestrian Access to Transit Plan
- Valley Transportation Plan 2040





Solutions that move you 52

### **Station Profile**

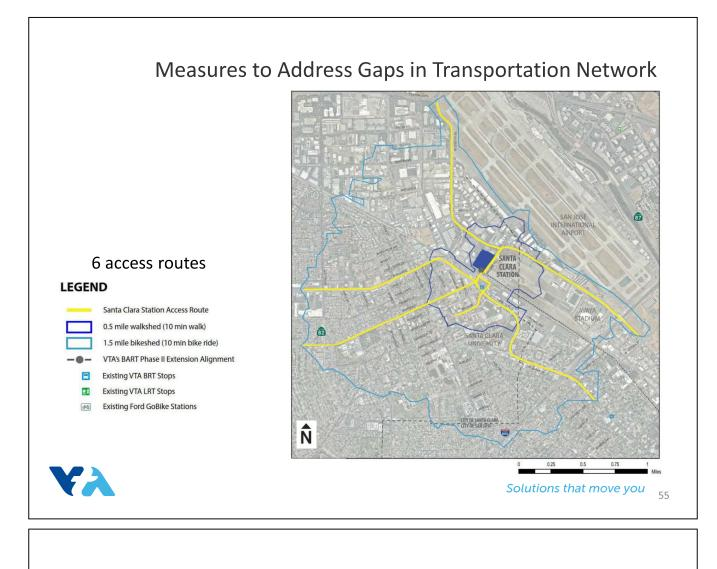


Key Considerations for Santa Clara Station Area

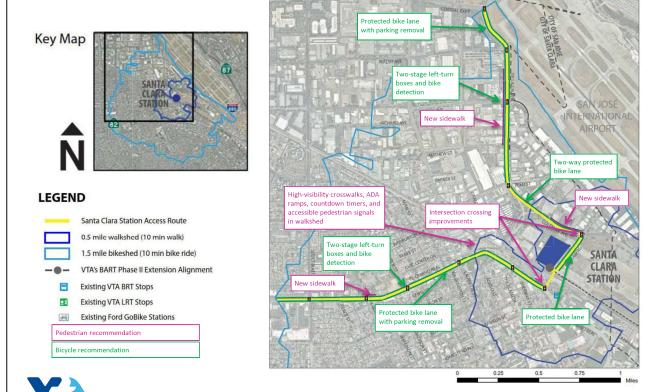
- Focus on pedestrian and bicycle connections
- Create new roadway connections in coordination with planned development
- Promote a range of access options

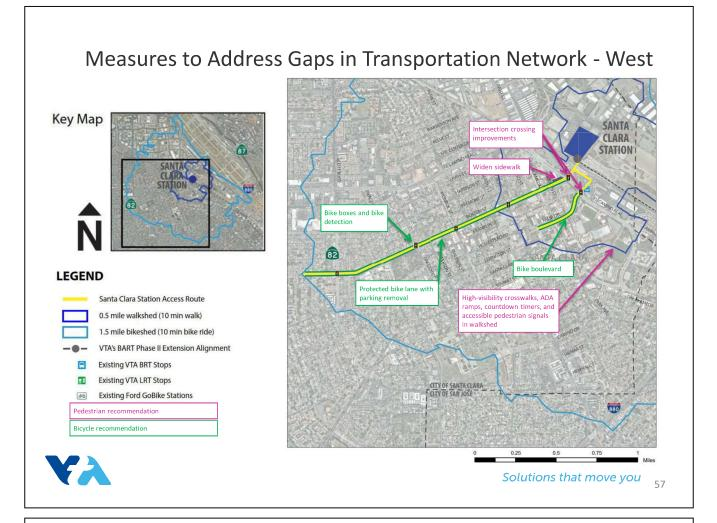




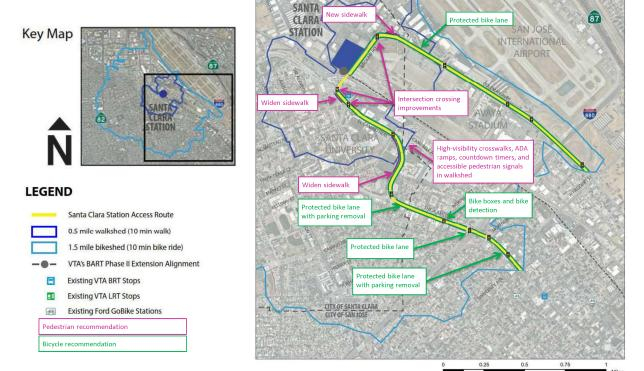


### Measures to Address Gaps in Transportation Network - Northwest





## Measures to Address Gaps in Transportation Network - Southeast





Solutions that move you 58

Next Steps

- Update station profiles to include Transportation Capacity Constraints
- Refine concepts for recommended network improvements
- Identify connections between station and TOD sites •
- Expand upon recommendations to integrate TOD opportunity sites
- Return to April CWG to present final project recommendations




Solutions that move you 59

# **Questions?**



Solutions that move you 60





wn / BART Tra

## **Downtown Precise Plan**

#### Background

2010-2035 General Plan identifies the Downtown Focus Area to support the development of;

- up to 129,300 square feet of new commercial uses; and
- 396 new residential units.





#### **Plan Boundary**

- Bounded by Benton, Monroe, Lafayette, and Homestead
- Total Size- 21 acres(approx.)
- Privately Owned Property 15 acres
  - Multiple property owners
  - Mix of older and newer lowermid density development
  - Housing, retail, and commercial
- City Owned Property 6 acres
  - Older strip mall development, office building, parking lots



63

#### City of Santa Clara The Center of What's Possible

### **Downtown Precise Plan**

#### Background

Previous Downtown revitalization efforts:

- 2007: Downtown Plan endorsed by City Council.
- 2010: Downtown Revitalization Plan Committee established.
- 2015 2017: Downtown/Super Block Project vision and objectives.
- 2018: Preparation of a Downtown Precise Plan in the 2018-2019 FY budget.



Santa Clara Downtown Revitalization Committee Meeting, April 20, 2017




## **Downtown Precise Plan**

**Background** 

#### **The Community's Vision**

Reconstructing the grid • street system is a priority.



65

ta Clara

#### **City** of Santa Clara The Center of What's Possible

## **Downtown Precise Plan**

#### **Recent City Council Actions**

- June 12, 2018: Approval • of an Option Agreement with Prometheus to purchase roadway easements.
  - Part of the grid street system.
- July 17, 2018: City • commitment to a Precise Plan.
  - Preparation of a Downtown Precise Plan included in the 2018-2019 FY budget.





## **Downtown Precise Plan**

#### **Downtown Precise Plan Scope**

The Precise Plan will guide new development through policies, guidelines, and illustrations for:

- Financial Feasibility
- Land Use
- Connectivity / Circulation
- Design Standards:
  - Buildings
  - Streets and Streetscapes
  - Open Space



67

### City of Santa Clara The Center of What's Possible

## **Downtown Precise Plan**

#### **Community Engagement**

- Online Engagement Tools
- Establish a Technical Advisory Committee (TAC)
- Establish a Downtown Community Advisory Group (DCAG)
- Public Workshops (3+)



**Request For Proposals** 


Proposers shall provide a draft scope of work for the following primary components:

- Community Engagement Expertise/Experience
- Market Demand Analysis Economic Sustainability
- Land Use Plan
- Connectivity

**Schedule** 

- Design Standards
- Environmental Review
- Help Develop an RFP for City Owned Properties


**Downtown Precise Plan** 



O

Clara





# **Next Steps**

**Eileen Goodwin, Facilitator** 



#### Next Steps

- Next CWG meeting: Thursday, February 7, 2019, 4:00-6:00 PM Location TBD
  - o Government Affairs Update
  - Phase II Update
  - o Transit Oriented Development Strategy & Access Planning Studies Update
  - o Construction Education & Outreach Plan
  - o Diridon Integrated Station Concept Plan
  - VTA's Process for Station Naming
  - Caltrain Electrification Update
- Action Items



Solutions that move you 73