Monterey Road Corridor

Community-Based Transportation Plan & Transit Corridor Study

Valley Transportation

Community Workshop #4 (Zoom) May 18, 2023

Project Partners:







SELECT LANGUAGE CHANNEL

ENGLISH

- This presentation will be in English. In your meeting/webinar controls, click Interpretation (World Icon) to listen to presentation in English.
- Select the language that you would like to hear: English (EN to hear the English interpretation).
- Please make sure you are not in the default channel "Off" but EN

Windows | macOS



SPANISH

- Esta presentación será llevada a cabo en español. En los controles de la reunión o el seminario, haga clic en Interpretación (figura de un mundo) para escucharla en español.
- Haga clic en el idioma que desee escuchar: ES (para escuchar la interpretación al español).
- (Opcional) Para escuchar solo el idioma interpretado, haga clic en Silenciar audio original.

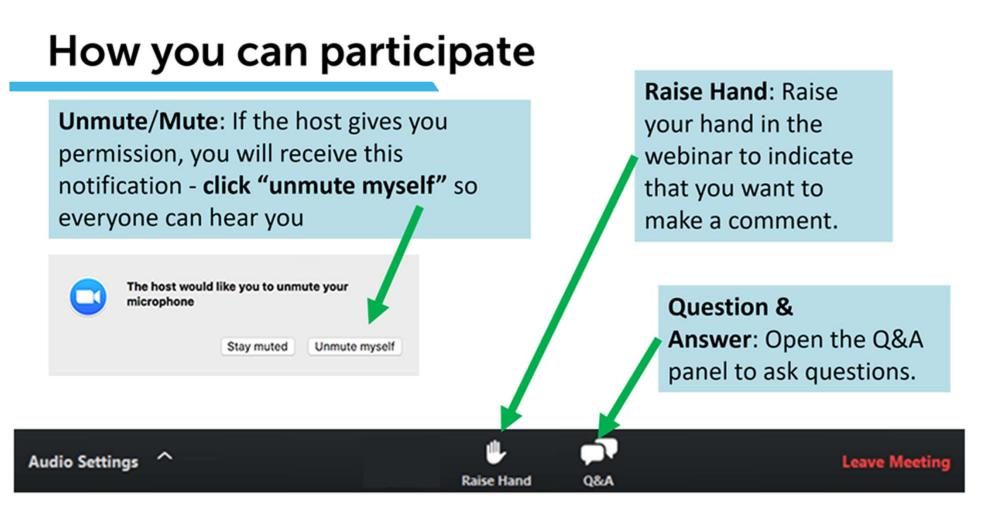
Android | iOS

•	Language Interpretation		Done
	Original Audio	2	~
	English Italian		
	Mute Original Audio	3	0

How to Participate: Virtual Meeting Etiquette

- Treat all participants with kindness, respect and consideration
- Type questions and comments in the Q&A.
- Mute your audio when you are not speaking.
- Raise your hand if you would like to speak during Q&A and lower your hand after speaking.
- VTA will not tolerate demeaning, discriminatory or harassing behavior and speech. VTA staff will remove participants who refuse to adhere to this code.

This event is being recorded by VTA for posting on vta.org.



This event is being recorded by VTA for posting on vta.org.

How you can participate



If you are participating by phone only, press ***9** to "raise your hand."

This event is being recorded by VTA for posting on vta.org.

Today's Goals

1/ Present Draft Multimodal Recommendations

2/ Collect Feedback and Suggestions

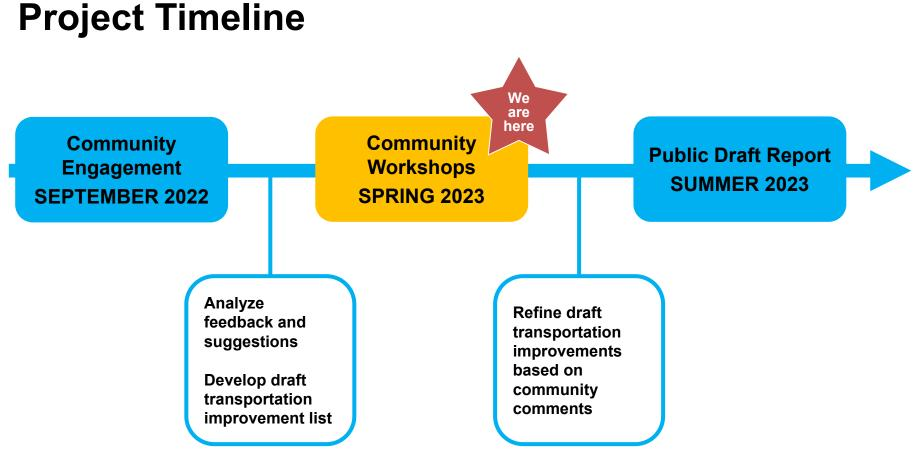


Project Goals

- Improve access, mobility, and safety for all ages and abilities and for all modes of transportation
- Engage residents and community organizations in conducting the analysis and shaping the recommendations.









Past Activities to Collect Feedback and Suggestions

180+ Survey Responses



2 Community Workshops





Focus Group Meetings



Past Activities to Collect Feedback and Suggestions

Rider Notifications/Nextdoor and Social Media Posts



VTA needs your input on the Monterey Corridor Transportation Plan! If you live, work, or commute through Monterey Road in San Jase, take a short survey to help improve mobility, safety, and opportunity along this corridor. Your answers will help shape the Monterey Corridor's Community-Based Transportation Plan, which will recommend projects like new bus shelters, improved bike lanes, safer intersections, better bus routes, better bike/pedestrian access, and others. Take the short survey

at: https://survey123.arcgis.com/share/e252ef4c045a44f2ba6f7315470934b 8?portalUrl=https://gis.vta.org/portal

For more details about the project, visit Monterey Corridor Community-Based Transportation Plan website at: <u>www.vta.org/monterey_cbtp</u>


Thank you for riding VTA and allowing us to serve you



Mailer (57,000 Addresses)



plan may address community accessmes such as big-top and patientian connectivity, public temporation manuface. Bie now bus defaces, or low most and strate improvements, and the integration of new inchronicity and the strategiest and The CDIP is focused on the stratech of Montonry Road between Alma Aversac, and Blosson Hill Road, which is about 5.5 miles long. The goals and adjustment of the CDIP are to:



Projects in the final plan may address important issues, including, but not limited, to bicycle and pedestrian exemutivity, public transportation memory, but provements, and integration of turbrinlay with transportation. The results of the final Community-Based Transportations Plan still be an essential tool for approximative statement approximative statement approximative statement approximative statement approximative statement approximative statement approximatives, and an approximative statement approximative statement approximatives and an approximative statement approximatives and approxim

Bus Stop Posts (45 stops)



Need Your Input! Monterey Corridor Transportation Plan!



VTA is initiating a Corridor Transportation Film for Monterey Road, generating between Arma Avenue and Bioscom Hel Road the CBy of all Jose. The plant is focused on improving modify options with an emphasis on the nearby underserved communities. Your feedback is key to the future of Monterley Road. Let all so Mont the Adaptace you face in your cash yraves and what you think might help to solve the concerns! Follow the GA-code for the short online survey.

For more details about the project, visit: Monterey Comidor Community-Based Transportation Plan Website at www.vta.orp/monteray..cbp

;Necesitamos su opinión! Plan de Cân Ý Kiến Đóng Góp của Quý VI! Kế Transporte para el Corredor de Monterey! Hoạch Văn Chuyễn tại Hảnh Lang Monterey

VTA est iniciando un Plan de Transporte para el Coreado de Montevey Toxol, queseránemis esta Alma Avenese y Biosono Hill Fload, en la Ciedad de Sario José. El plan as enfoca an majora las opciones de movilidad con árilas comenzaios en ol elare para el Netro de Morteney Riost., Hélgeno estave tos desafon que enfrenta na sua vajes díació o lo que crie que podrá ayudar a senciver so percopionema figuer texe de CA para la

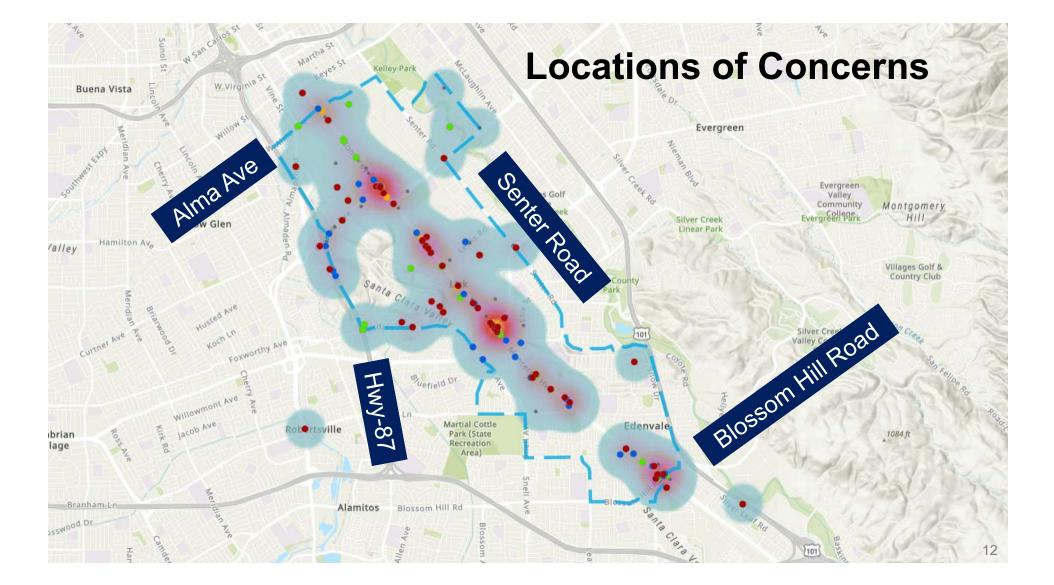
breve encuesta en línea. Para obtener más detalles sobre el proyecto viste: El sito web del Plan de Transporte Basado en la Comunidad del Corredor de Monterey, <u>work via argithanterey</u>, chip VTA đang hhôi sương Nế Hoach Văn Chuyển tải Hành Lạng cho Konstewy Poach Arthrong là giữa Alma Awmaw và Biosanon Hill Road ở Thinh phố San Joan kế hoach này lại bưng vào việc cũ hiện các lựa choa đi chuyển với sự nhận manh vào các ôơng đông không được phục vu giả nó. Phán hội của quỳ vi là chia khôa cho tương lai của Konstewy Road. Hủy cho ching bưiến nhận bhô hình quỳ vị phải đối mắt tong các chuyển đi hàng nghy của quỳ vi nghi đối mắt tong các chuyển đi hàng nghy của quỳ vi nghi đối mắt tong các chuyển đi hàng nghy của quỳ vi nghi đối mắt tong các chuyển dĩ hàng diện cuộc khôna dử trực trướn ngắn.

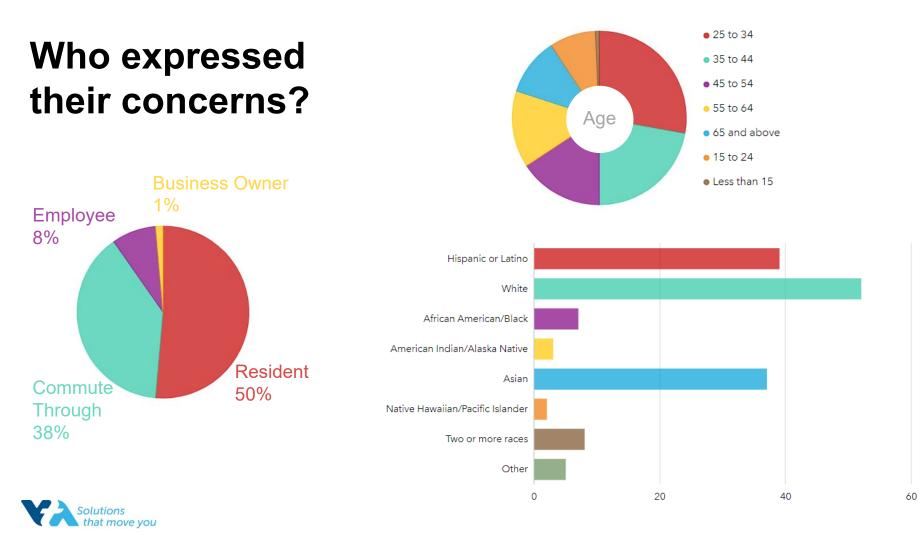
Để biết thêm chi biết về dự ân này, hầy truy cập: Trang Web Kế Hoạch Vận Chuyển dành cho Cộng Đồng tại Hánh Lang Monterey www.xha.org/monterey.cbbg

(408) 321-2300 · TTY (408) 321-2330 · customer.service@vta.org

Summary of Transportation Concerns







Locations Concerning People the Most:

RANK	LOCATION NAME
1	Monterey Road/Capitol Expressway Intersection
2	Monterey Road/Tully Road Intersection
3	Monterey Road/Blossom Hill Road Intersection
4	Monterey Road/Branham Lane Intersection
5	Monterey Road/Montecito Vista Drive Intersection
5	Monterey Road/Fehren Drive (Caltrain Capitol Station) Intersection
6	Monterey Road/Alma Avenue Intersection
6	Monterey Road/Skyway Drive Intersection
6	Curtner Avenue/SR-87 Interchange
7	Monterey Road/Old Tully Road Intersection
7	Monterey Road/Southside Drive Intersection
7	Monterey Road/Umbarger Road Intersection



Summary of Concerns

Safety

- High car speeds along Monterey Road and some neighborhood streets
- **Unsafe to walk** large intersections, rail crossings, insufficient crossing time, lack of lighting, lack of midblock crosswalk markings
- **Unsafe to bike -** conflicts at right turns especially interchanges. Hard to make left turns at large intersections
- Unhoused individuals; people wandering in the street
- Sideshows triggered safety concerns
- Need bus stop lighting to feel safe at dark

Connectivity/Accessibility

- Poor sidewalk conditions, missing sidewalks and crosswalks, ADA *in*compliant sidewalks and curb ramps
- Need pedestrian and bicycle connection to Caltrain Capitol Station, bus stops, and connection to and across Communication Hill

Other

- Congestion during school hours
- Need better bus stop amenities, more bus stops
- Relocation of bus stops
- More bus services during off peak hours
- Better pickup/dropoff areas at Caltrain Station for bus and TNC (Uber/Lyft, etc) riders



Draft Recommendations



Areawide Pedestrian Infrastructure Improvements





Areawide Bicycle Facility Upgrade



Protected bike lanes as a part of Senter Road Vision Zero Safety Project



Parking protected bike lanes on Lean Avenue



Areawide Neighborhood Traffic Calming

Traffic Calming are measures to address speeding and aggressive driving, particularly, in neighborhood streets





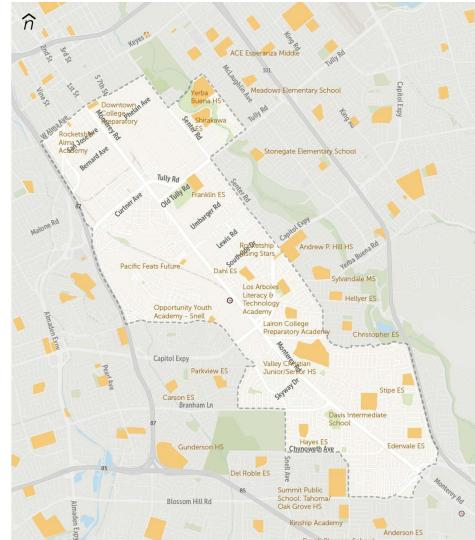
City of San Jose's Traffic Calming Toolkit can be found at https://www.sanjoseca.gov/your-government/departmentsoffices/transportation/safety#:~:text=The%20traffic%20calming%20toolkit%20serves,and%20cons%2C%20and%20approximate%20costs.

Implement Citywide School Safety Program Priority Improvements

Addressing pedestrian/bicycle safety, adult crossing guard needs, parking, speeding, and traffic congestion







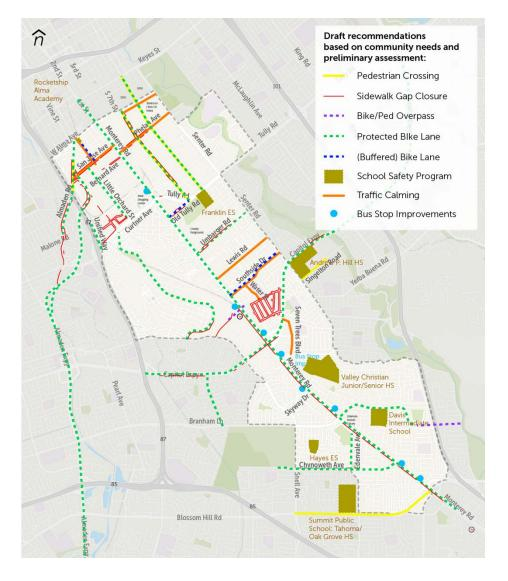
Implement Citywide School Safety Program Priority Improvements - Example





Draft Recommendations





Thank You!

For more information or provide feedback contact: VTA Community Outreach at community.outreach@vta.org

