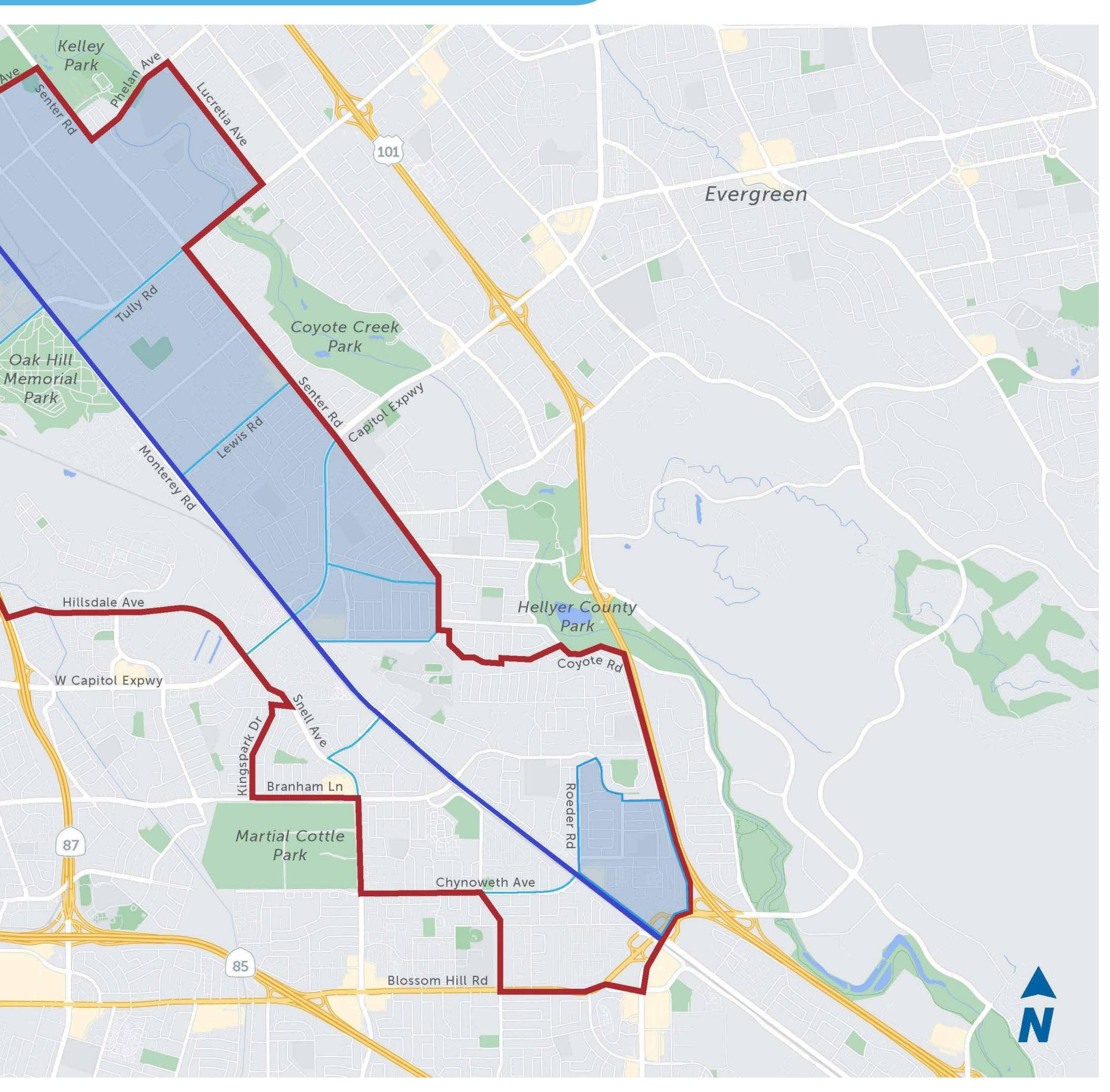
## **Study Area & Equity Priority Communities**

Almaden Expw

#### LEGEND

Willow Glen

- CBTP Boundary
- Monterey Corridor
  - Equity Priority Community Census Tracts
  - Non-Equity Priority Community Census Tracts



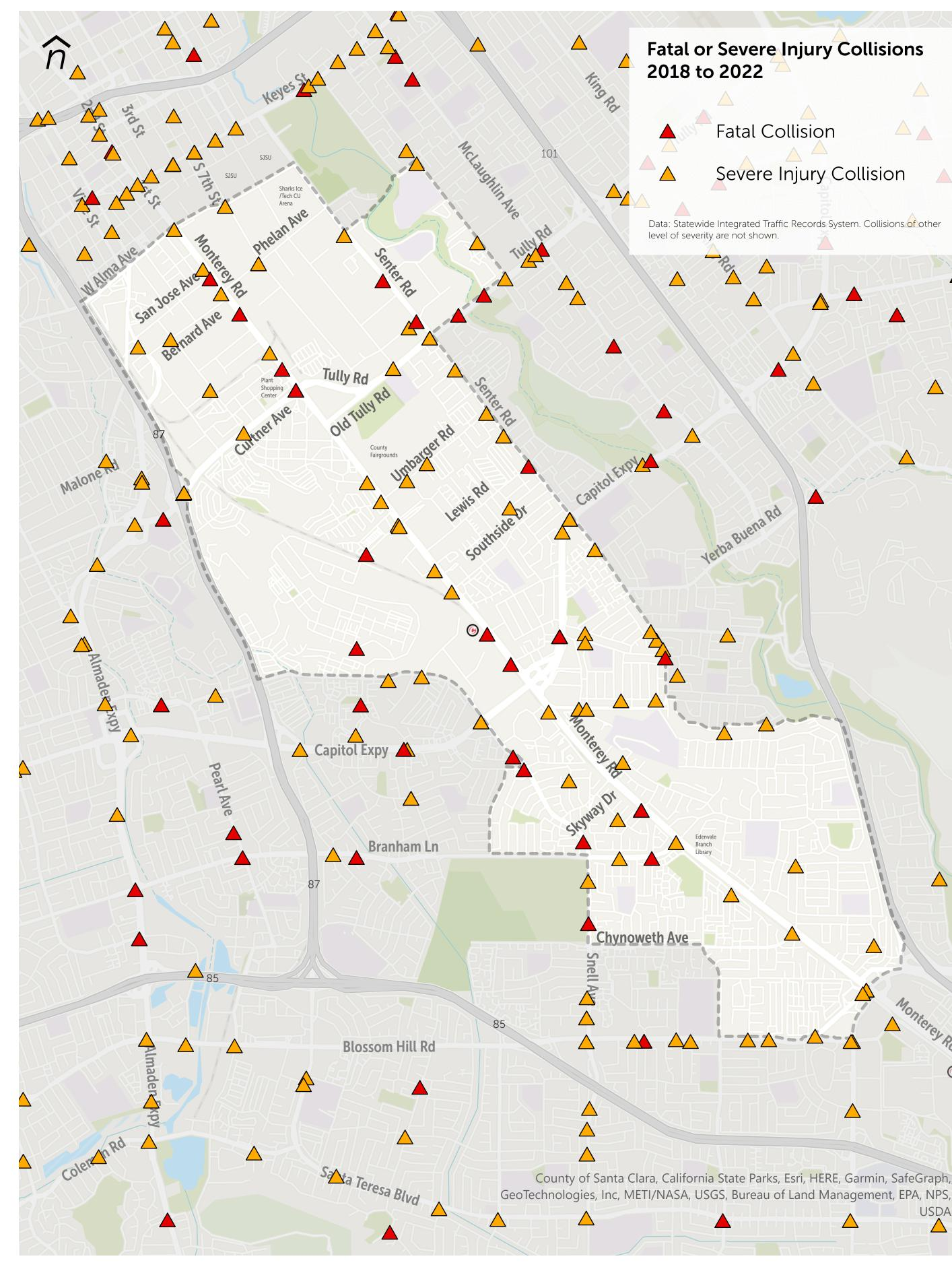
#### MONTEREY CORRIDOR COMMUNITY-BASED TRANSPORTATION PLAN



# Fatal or Severe Injury Collisions (5-Year Total)

Data retrieved from California Statewide Integrated Traffic Records System 2018 to 2022. Note that collisions of other levels of severity, or property damage only collisions, are not shown on these maps.

USDA



[LEFT] This map shows all traffic collisions from 2018 to 2022 that resulted in someone killed or severely injured. [RIGHT] This map shows the

pedestrians or bicyclists killed or severely injured in those collisions.

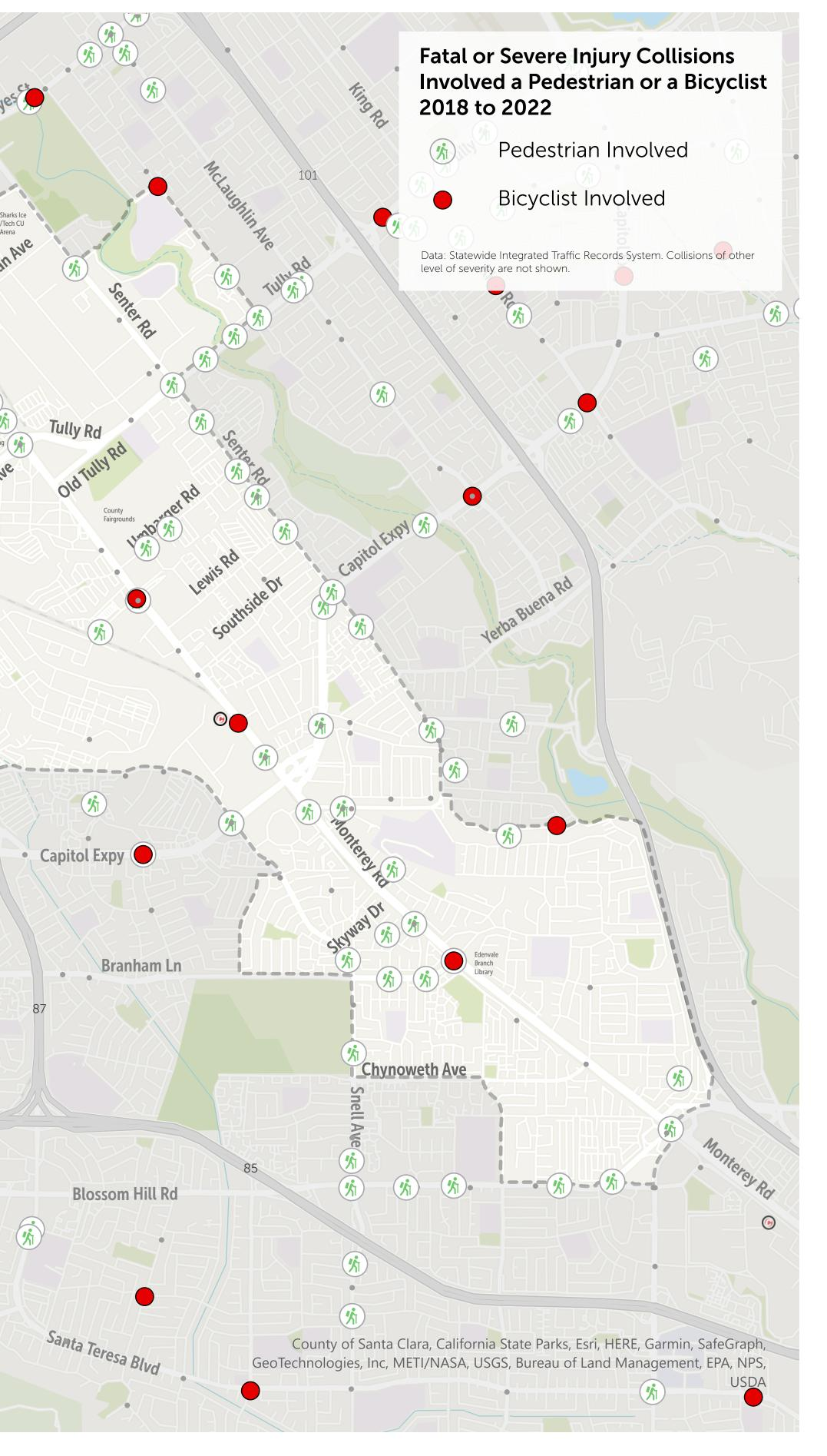
**%** 

(1/1)

×1

#### **MONTEREY CORRIDOR COMMUNITY-BASED TRANSPORTATION PLAN**



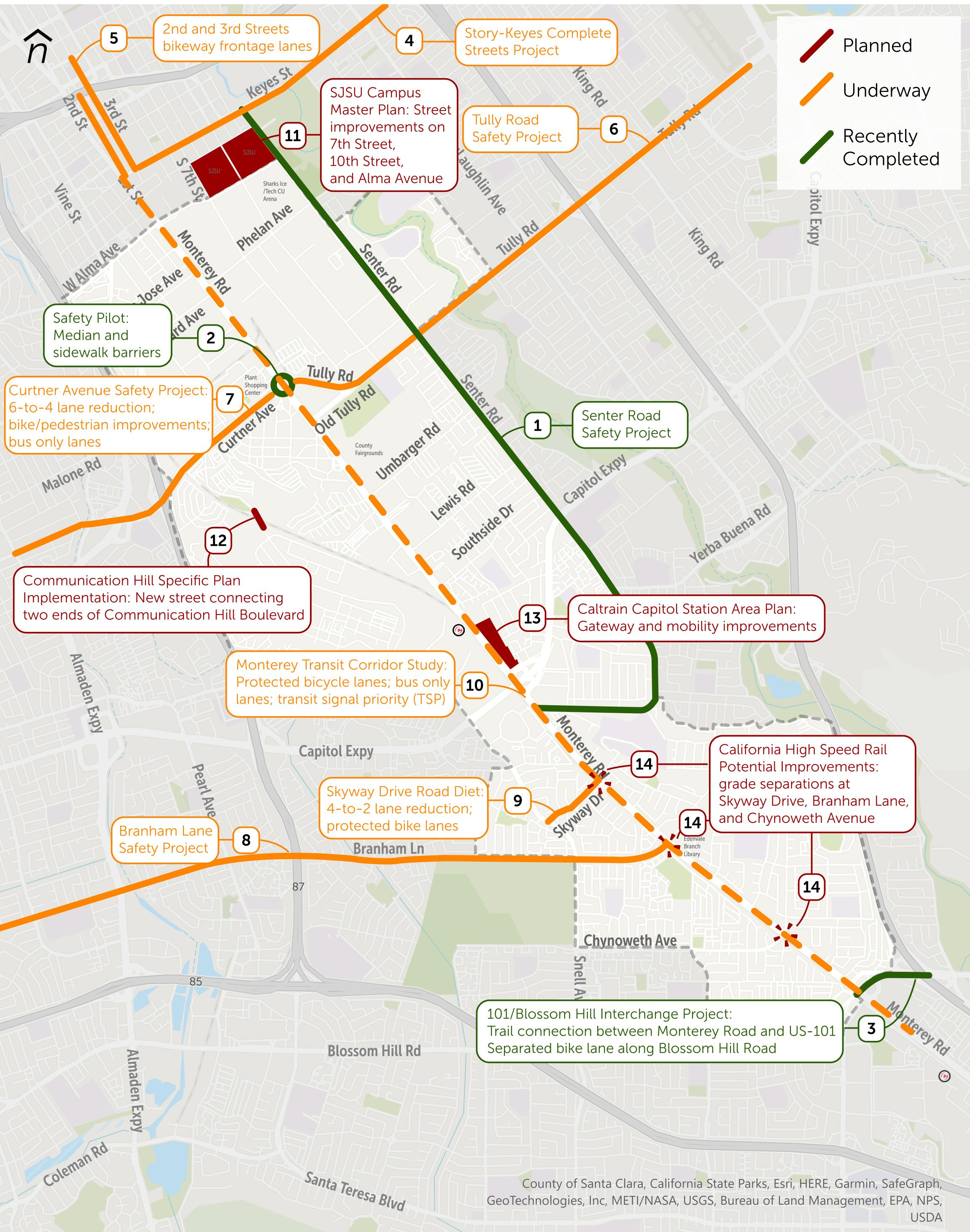


# Planned, Underway, & Recently Completed

#### MONTEREY CORRIDOR COMMUNITY-BASED TRANSPORTATION PLAN



This map illustrates projects relevant to the study area of the Community-Based Transportation Plan that are recently completed, underway, or planned.

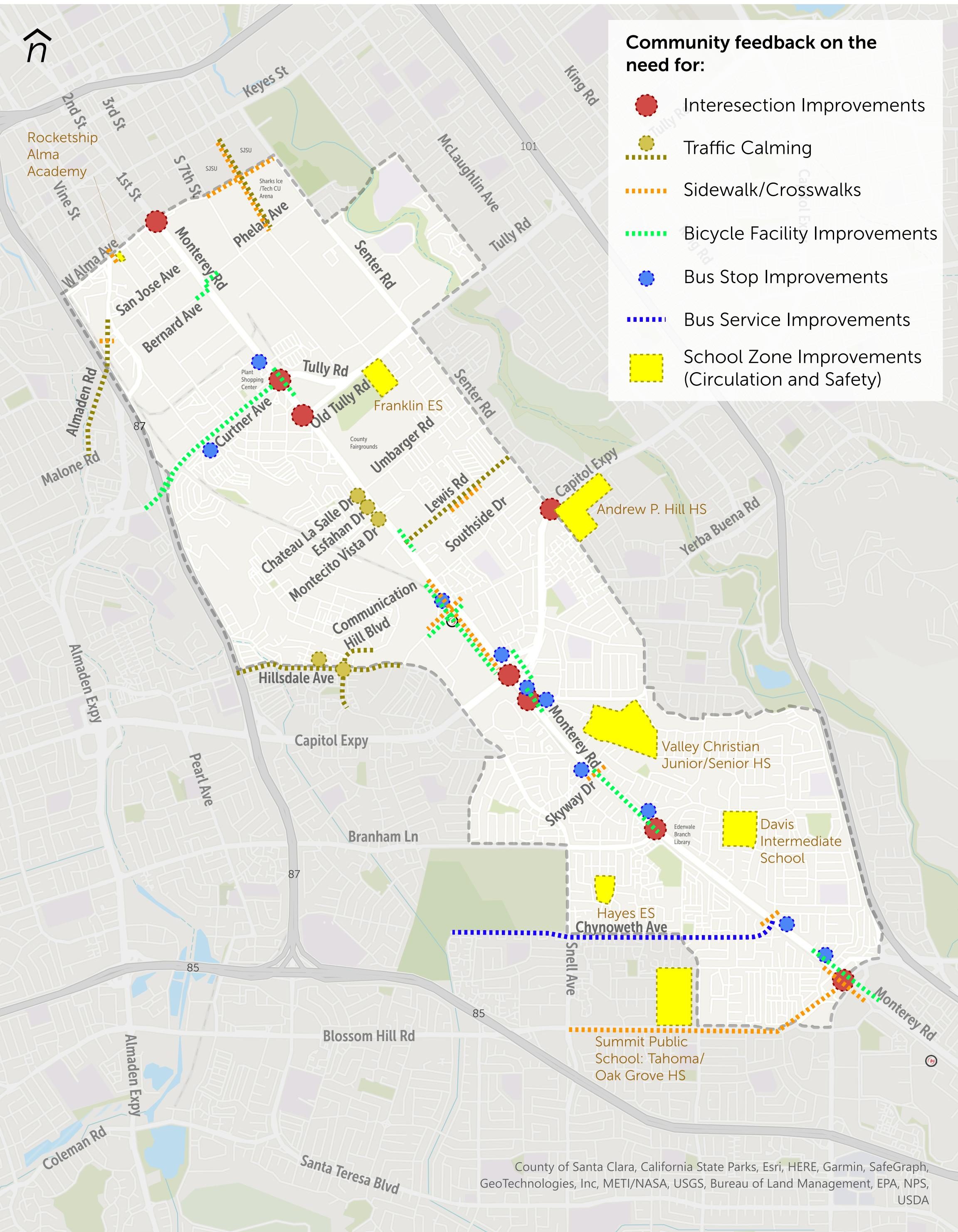


# **Community Needs Summary**

#### MONTEREY CORRIDOR COMMUNITY-BASED TRANSPORTATION PLAN



This map shows all community concerns and suggestions collected through various channels including surveys, emails, phone calls, and community workshops.



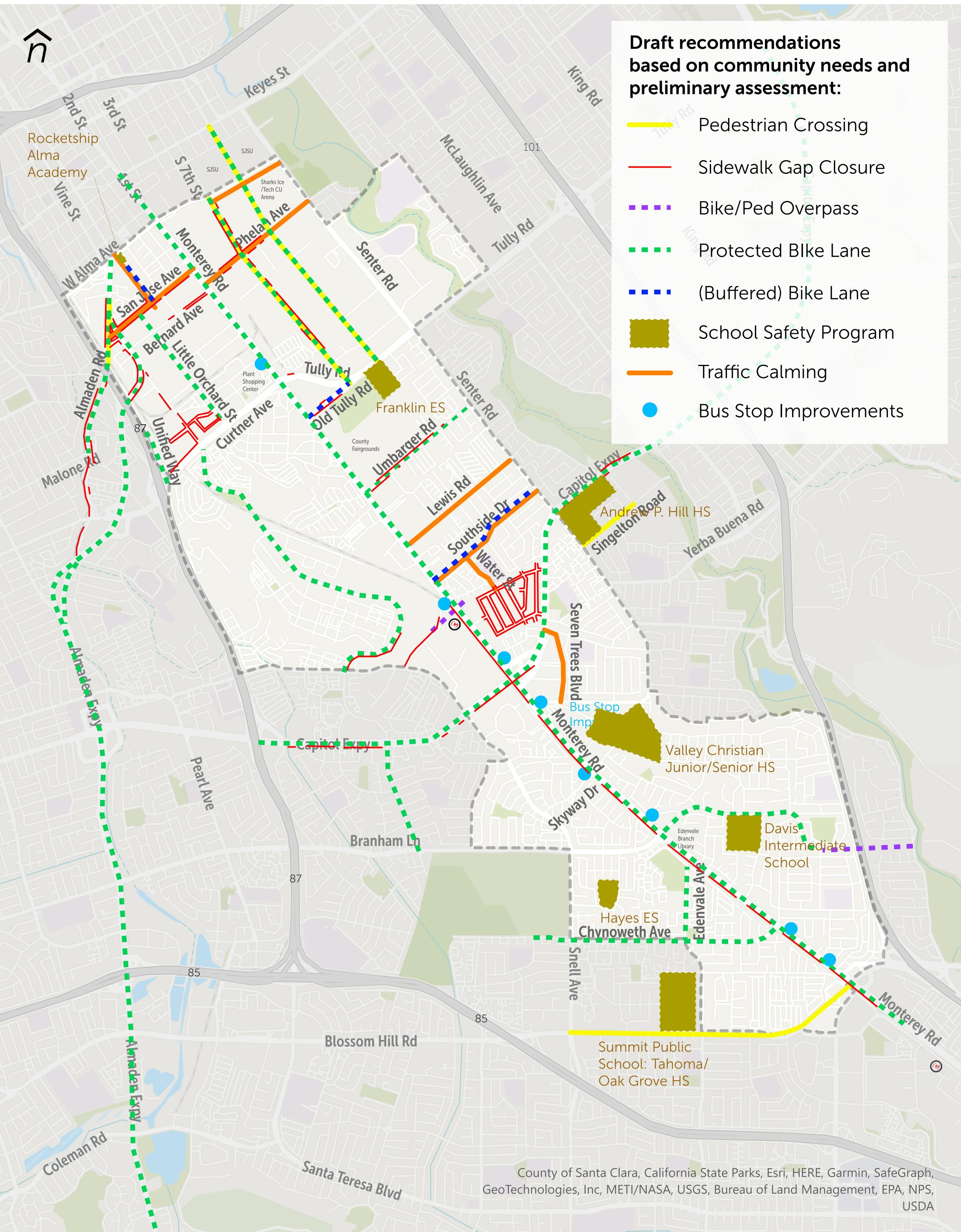
### Draft

### Recommendations

#### MONTEREY CORRIDOR COMMUNITY-BASED TRANSPORTATION PLAN



This map shows the big picture recommendations based on community needs and staff's preliminary assessment.



and depending upon the geometry of each location.

### Pedestrian Infrastructure Improvements




#### New High Visibility Crosswalks



#### Sidewalk Gap Closing

### Below are images that help visualize the draft recommendations. Actual design will be based on City, County, or State design standards

### **Bicycle Infrastructure Improvements**



#### **Buffered Bike Lanes**



#### **Protected Bikeways**

#### **MONTEREY CORRIDOR COMMUNITY-BASED TRANSPORTATION PLAN**





#### **Bicycle and Pedestrian Overpass**



Below are images that help visualize the draft recommendations. Actual design will be based on City, County, or State design standards and depending upon the geometry of each location.

#### School Safety Program



**School Traffic and Parking Improvements** 



#### **Crossing Guard Needs**




**Example - Striping, Marking, and Signing Improvements** 

#### **MONTEREY CORRIDOR COMMUNITY-BASED TRANSPORTATION PLAN**








Below are images that help visualize the draft recommendations. Actual design will be based on City, County, or State design standards and depending upon the geometry of each location.

### Traffic Calming



# Traffic Circle



**Corner Bulbout** 



#### Speed Feedback Sign

#### **MONTEREY CORRIDOR COMMUNITY-BASED TRANSPORTATION PLAN**





#### Median



Spot Enforcement

Below are images that help visualize the draft recommendations. Actual design will be based on City, County, or State design standards and depending upon the geometry of each location.

### **Transit Improvements**



**Bus Shelters/Seating** 

See plots for Monterey Road transit corridor conceptual designs.



#### **MONTEREY CORRIDOR COMMUNITY-BASED TRANSPORTATION PLAN**





### **Transit Signal Priority**