Community-Based Transportation Plan Monterey Road Corridor

Community Meetings 9/30/2022 & 10/7/2022



Meeting Purpose and Today's Activities

Collect community concerns and suggestions about transportation within and around the study boundary.

Activity 1: Short Presentation and Q&A

Activity 2: Stick around: Open House

Project Partners:



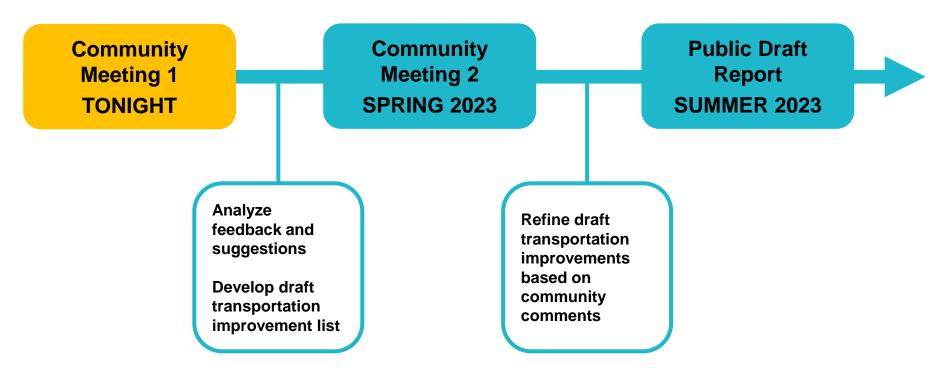




Project funded by:



Project Timeline

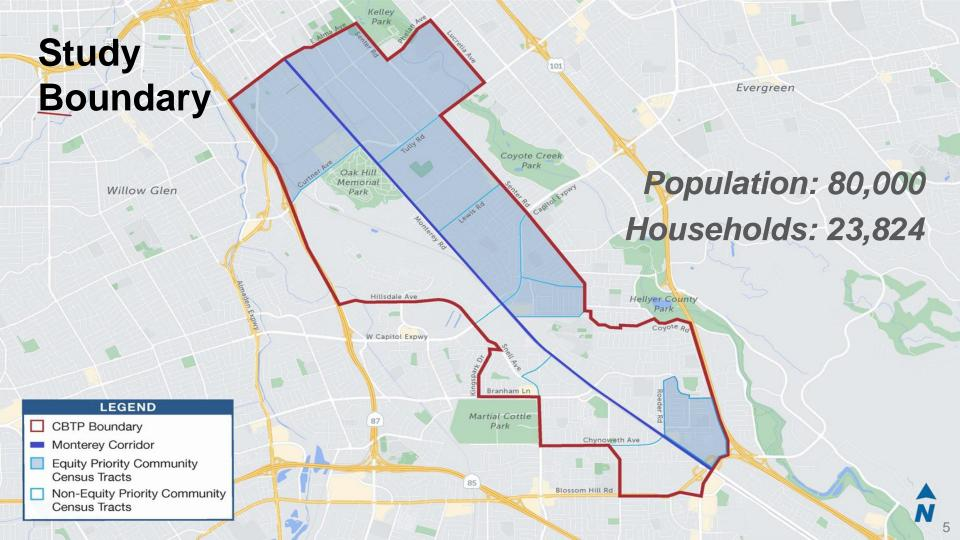




Project Goals

- Improve access, mobility, and safety for all ages and abilities and for all modes of transportation
- Engage residents and community organizations in conducting the analysis and shaping the recommendations.





Existing Multimodal Facilities and Performance

- Bicycle and Pedestrian Network
 - Class II, Class II buffered
 - Sidewalks and Crosswalks
- Transit Services
 - Bus routes RAPID 568, 68, and 66
 - Caltrain

- Traffic Volumes
- Motor Vehicle Speeds
- **Traffic Collisions**



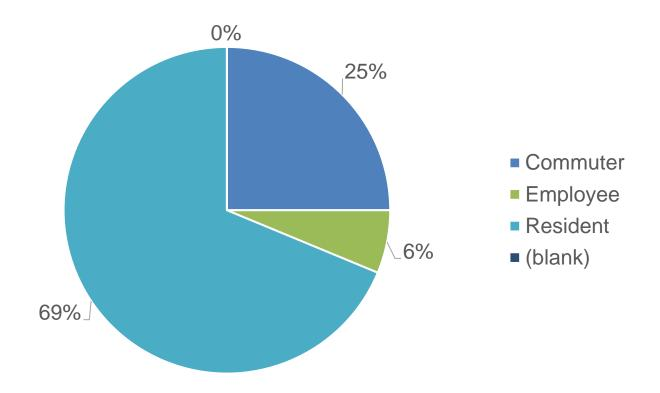




WHAT HAVE WE HEARD SO FAR?

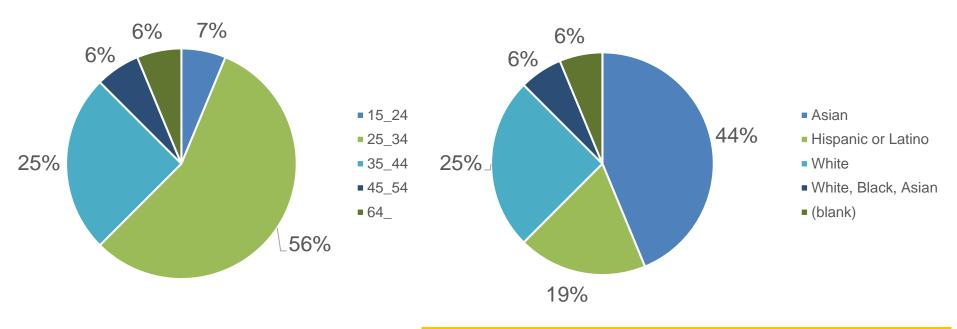


Live, Work, Own Business, or Commute





Age, Race, and Ethnicity





Choices Given (Select All that Apply)

Hispanic or Latino; White; African American/Black; American Indian/Alaska Native; Asian; Native Hawaiian/Pacific Islander; Two or More Races; Other; If Other, Please specify.

US Census: Measuring Racial and Ethnic Diversity for the 2020 Census

How many days a week do you ___ on Monterey Road?







2 Days
Ride a Bike/
E-Bike





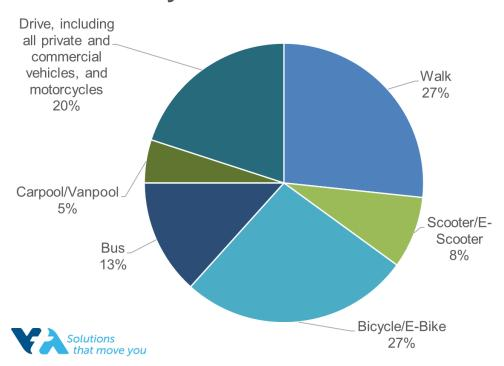
Facility Rating

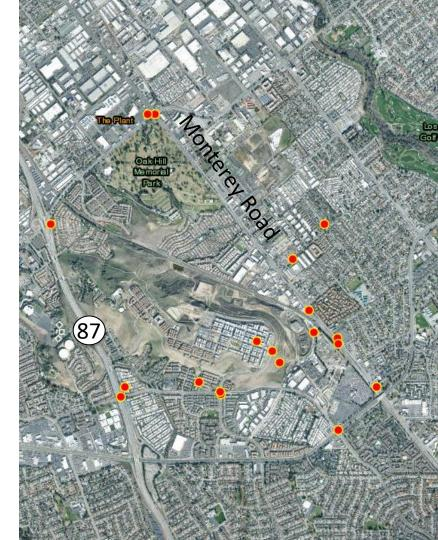




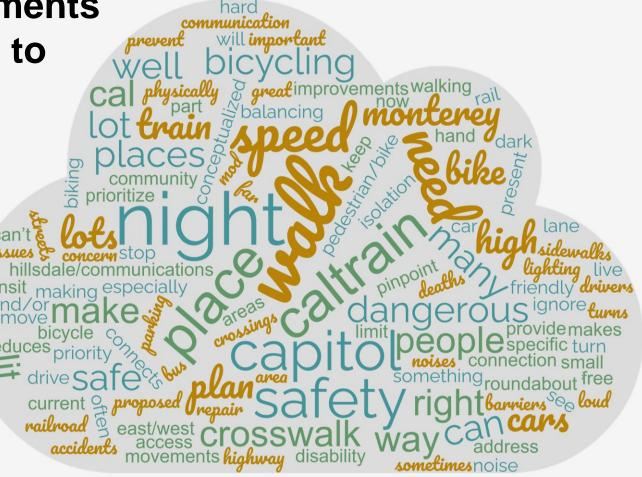
Locations of Concern

Concerns by Mode





What improvements would you like to see?



The deadline to participate in this survey is Friday, December 30, 2022.

TAKE THE SURVEY NOW!





THANK YOU!

