VTA's BART Silicon Valley Phase II Extension Project

Santa Clara Community Working Group

April 26, 2018



Solutions that move you

Agenda

- Follow-up Items & Work Plan
- Phase II Update
- · Government Affairs Update
- New Member Process
- Construction Education Outreach Plan
- San Jose Diridon Integrated Station Concept Plan
- Transit Oriented Development Strategy & Access Planning Studies Update
- CWG Next Steps



Solutions that move you

Role of the CWG

- Be project liaisons
- Receive briefings on technical areas
- Receive project updates
- · Build an understanding of the project
- Collaborate with VTA
- Contribute to the successful delivery of the project



Solutions that move you

3

Your Role as a CWG Member

- Attend CWG meetings
 - Bring your own binder (BYOB)
- Be honest
- Provide feedback
- Get informed
- Disseminate accurate information
- · Act as conduits for information to community at large



Role of the CWG Team

| CWG Team Member | Role |
|-----------------|--|
| Eileen Goodwin | Facilitator |
| Karen Gauss | Primary Outreach Contact |
| Jill Gibson | Phase II Planning Manager |
| Erica Roecks | Technical Lead |
| John Davidson | City of Santa Clara – Planning Liaison |
| Ahmad Qayoumi | City of San Jose – DOT Liaison |



Solutions that move you

5

Upcoming Meetings

New CWG Dates

(http://www.vta.org/bart/upcomingmeetings)

- June 14, 2018 4:00-6:00 PM
- September 13, 2018 4:00-5:30 PM
- November 15, 2018 4:00-5:30 PM
- February 7, 2019 4:00-6:00 PM
- April 18, 2019 4:00-6:00 PM

VTA Board of Directors

(http://www.vta.org/get-involved/board-of-directors)

- May 3, 2018 5:30 PM
- June 7, 2018 5:30 PM



Follow-Up Items



Solutions that move you

Follow-Up Items

- Confirm the percentage of electrification budget that comes from High Speed Rail
 - HSR contributed \$713 Million, approximately 36% of total project cost



Phase II Update

Jill Gibson, VTA



Recap of April 5, 2018 VTA Board Meeting



Current Environmental Timeline

| Scoping Meetings | February 12, 17, and 19, 2015 |
|----------------------------------|----------------------------------|
| Draft SEIR Public Review | December 28,2016 – March 6, 2017 |
| Draft SEIR Public Hearings | January 25, 26, and 30, 2017 |
| Responded to Comments | February 2017 – February 2018 |
| Final SEIR Published | February 21, 2018 |
| VTA Board Certification of SEIR. | April 5, 2018 |
| FTA Record of Decision | June 4, 2018 |



Solutions that move you 11

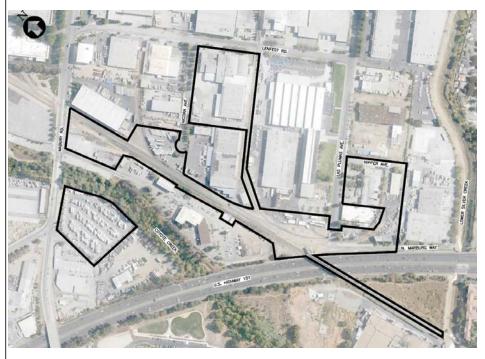
April 5, 2018 VTA Board Action

- 1. Certified that the Subsequent Environmental Impact Report (SEIR):
 - Meets the requirements of CEQA;
 - Represents the independent judgment of the Lead Agency; and
 - Reviewed and considered SEIR.
- 2. Adopted:
 - Findings;
 - Facts in Support of Findings; and
 - Statement of Overriding Considerations.
- 3. Adopted a Mitigation Monitoring and Reporting Program.
- 4. Adopted the Recommended Project Description and Approved the Phase II Extension Project that consists of the BART Extension with **Transit-Oriented Joint Development**





East Tunnel Portal Construction Staging Areas



- Connection to VTA's BART Silicon Valley Phase I Extension
- Space for staging of construction equipment and materials
- Space for excavated materials from tunnel



Alum Rock/28th Street Station



- Subway station
- Street-level entrances
- Systems facilities
- **BART Parking** (1,200 spaces)
- TOJD: office, retail, and residential land uses



Solutions that move you

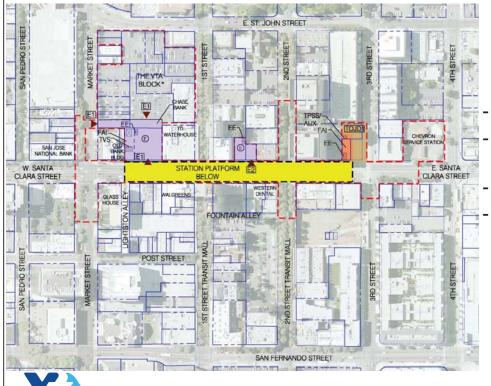
13th and Santa Clara Street Ventilation Structure



- Mid-Tunnel **Ventilation Structure**
- **Emergency access** for first responders
- TOJD: retail land uses



Downtown San Jose Station – West Option

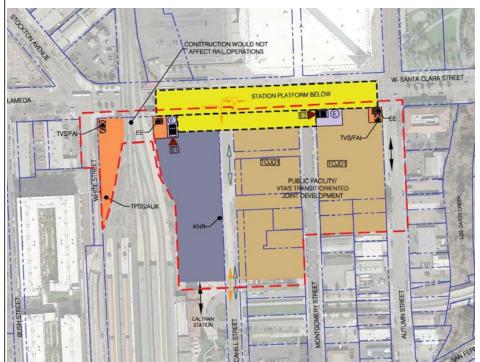


- Subway station Street-level entrances
- Systems facilities
- TOJD: office and retail land uses

Solutions that move you

17

Diridon Station – North Option



- Subway station
- Street-level entrances
- Systems facilities
- Reconfigured VTA bus transit center
- TOJD: office and retail land uses



Stockton Avenue Vent Structure Options



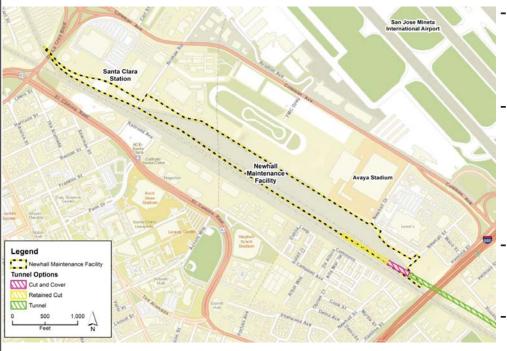
- Mid-Tunnel Ventilation Structure
- Emergency access for first responders
- TOJD: retail land uses



Solutions that move you

19

Newhall Maintenance Facility



- Facilities for routine maintenance of rail cars
- routine
 maintenance of
 non-revenue/
 maintenance
 vehicles
- Capacity to store up to 200 rail cars
- West tunnel portal



10

Santa Clara Station



- At-grade station
- Below-grade concourse
- Systems facilities
- BART Parking (500 spaces)
- Enhanced underground pedestrian connection to Caltrain Station
- TOJD: office, retail, and residential land uses

Solutions that move you

1

Summary of Transit Oriented Joint Development (TOJD)

| Location | Residential (dwelling units) | Retail (square feet) | Office (square feet) | Parking (spaces) |
|---|------------------------------|----------------------|----------------------|------------------|
| Alum Rock/28th Street Station | 275 | 20,000 | 500,000 | 2,150 |
| Santa Clara and 13 th Streets Ventilation Structure | N/A | 13,000 | N/A | N/A |
| Downtown San Jose Station – West Option | N/A | 10,000 | 35,000 | 128 |
| Diridon Station North Option | N/A | 72,000 | 640,000 | 400 |
| Stockton Avenue Ventilation Structure | N/A | 15,000 | N/A | N/A |
| Santa Clara Station | 220 | 30,000 | 500,000 | 2,200 |

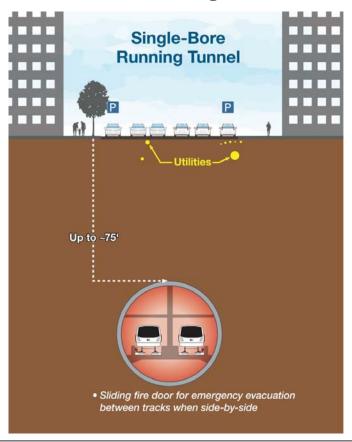
Source: VTA 2018. Table 2-3 in Final SEIS/SEIR.

Note: Densities and parking spaces are based on the General Plans and Specific Plans of the Cities of San Jose and Santa Clara



4/26/18

Single-Bore Tunnel Concept





23

Mitigation Monitoring and Reporting Program (MMRP)

What it is:

 Consolidated list of all mitigation measures in the environmental document

What it will do:

 Will ensure all promises made in the environmental document will be carried forward through construction

When it will be implemented:

Prior to, during, and after construction



Representative Mitigations During Construction

Noise Mitigation

- Installation of temporary noise barriers
- Noise monitoring during construction

Vibration Mitigation

- Pre-/Post-Construction Building Surveys
- Vibration monitoring during construction

Parking Mitigation (NEPA only)

Replacement Parking at Diridon Station during construction

Cultural Resources Mitigation

Measures to protect both archaeological and historic architectural resources



Solutions that move you 25

Construction Outreach Management Program

Construction Education and Outreach Plan (CEOP)

to foster communication during construction between VTA, various municipalities, and the public

Construction Transportation Management Plan (CTMP)

to coordinate location-specific circulation and access within and around the construction areas for all modes

Emergency Services Coordination Plan (ESCP)

to minimize impact to local emergency service routes and response times due to construction activities

...to be incorporated into all plans and specifications of all contracts through which Phase II will be implemented.



Questions?



Solutions that move you 27

FTA's Expedited Project Delivery Pilot Program





Expedited Project Delivery (EPD) Pilot Program

- FTA pilot within Capital Investment Grant (CIG) Program
- · Criteria and procedures not established
- Limited submittal, potentially including:
 - · Scope, Schedule, Budget/Cost estimate
 - Project Justification Criteria and Metrics/Response
 - Financial Plan with local commitment
 - Private-Public-Partnership (P3) Plans (TOD at station locations)
 - Procurement Plan
 - Expedited Technical Capacity Review submittal of Project Management Plan (PMP) and Safety and Security Management Plan (SSMP) only



Solutions that move you

29



Expedited Project Delivery (EPD) Pilot Program

- A lot of interest in this program by the administration
- Reduces Full Funding Grant Agreement date by approximately 1-year
- Federal share is capped at 25 percent
- If EPD is pursued, VTA's CIG/New Starts process suspended with no prejudice to re-enter CIG later if EPD does not work out



Questions?

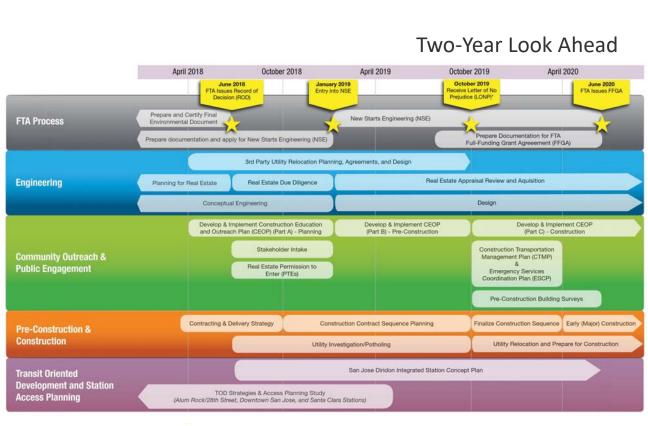


Solutions that move you 31

2-Year Look Ahead



16





Legend:



*Schedule subject to updates

Solutions that move you

33

FTA Process

April - December 2018

- Certify Final Environmental Document (VTA Board Certified Document on 4/5/18)
- Prepare documentation and apply for New Starts Engineering (NSE)

Engineering

April – December 2018

- Planning for Real Estate & Real Estate Due Diligence
- Continue Conceptual Engineering
- Procure General Engineering Contractor (GEC)
- Develop Master Cooperative Agreements with City partners
- Begin 3rd Party Utility Relocation Planning & Agreements



17

Community Outreach & Public Engagement

April – December 2018

- Develop & Implement CEOP (Part A) Planning
- Stakeholder Intake
- Real Estate Permission to Enters (PTEs)

Pre-Construction & Construction

April – December 2018

- Develop Contracting & Deliver Strategy
- Begin Construction Contract Sequence Planning
- Begin Utility Investigation/Potholing

TOD & Station Access Planning

April – December 2018

- TOD Strategies & Access Planning Study
- San Jose Diridon Integrated Station Concept Plan



Solutions that move you

2 E

Questions?



Government Affairs Update

Aaron Quigley, VTA



37

Regional Measure 3 (RM 3)

What is it?

- A potential \$3 toll increase on the region's seven state-owned bridges
- Phased in by 2025
- Supports defined significant highway and transit projects
- Majority vote required in all nine Bay Area counties on June 5, 2018

Impact on BART Phase II

Generates \$4.45 billion and diversifies the funding plan for BART Phase II and projects that connect to it:

- BART Silicon Valley Extension Phase II: \$375 million
- Expansion of the San José Diridon Station Complex: \$100 million
- Eastridge to BART Regional Connector: \$130 million



Proposition 69

What is it?

- The Transportation Taxes and Fees Lockbox & Appropriations Limit Exemption Amendment
- Will appear on the June 2018 ballot
- Constitutionally protects revenues under SB 1 Road Repair and Accountability Act of 2017

Impact

- Revenue from the diesel sales tax would fund transit and rail projects
- Transportation Improvement Fee (TIF) would be dedicated to roads and transit projects
- TIF provides:
 - \$245 million annually to the Transit and Intercity Rail Capital Program (TIRCP)
 - Potential source for \$730 million BART Phase II grant



Solutions that move you

30

Questions?



New Member Process

Eileen Goodwin, Facilitator



CWG New Member Onboarding

June

FTA Record of Decision

Summer

New member orientation

September

New members join CWG



CWG Nominee Criteria

- 1. No more than one seat per organization across all CWGs.
- 2. Nominee must live or work within ½ mile from the alignment/Represent a group or organization focused specifically on issues within the $\frac{1}{2}$ mile
- 3. Nominee must not be an elected official or working directly for an elected official representing San Jose, Santa Clara or Santa Clara County
- 4. Nominee must not have conflict of interests in relation to the project in the following categories:
 - a. Property
 - b. VTA current or potential vendors/consultants/contractors



Solutions that move you 43

Questions?



4/26/18

Construction Education and Outreach Plan

Gretchen Baisa, VTA



How does VTA plan on minimizing construction impacts?

Construction Outreach Management Program (COMP)

Construction Education and Outreach Plan (CEOP)

to foster communication during construction between VTA, various municipalities, and the public

Construction Transportation Management Plan (CTMP)

to coordinate location-specific circulation and access within and around the construction areas for all modes

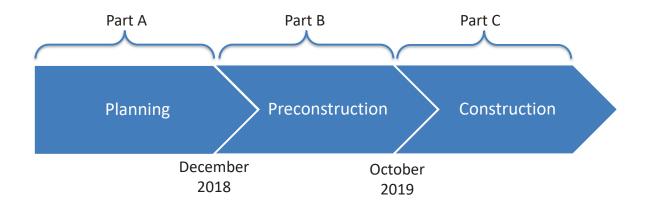
Emergency Services Coordination Plan (ESCP)

to minimize impact to local emergency service routes and response times due to construction activities

Will be incorporated into all plans and specifications of all contracts through which Phase II will be implemented



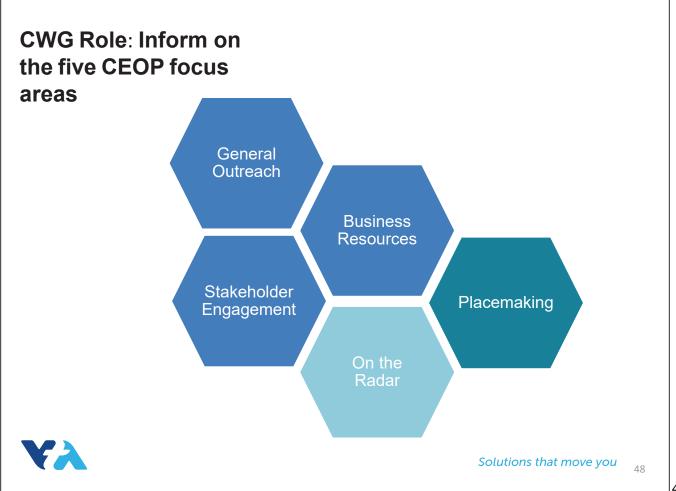
Construction Education and Outreach Plan Timeline





Solutions that move you

47



CEOP Elements



Educate general audiences and communities located along the Phase II alignment to raise visibility of the commitment made to deliver the next six-miles of VTA's BART Silicon Valley.

Identify individual stakeholders most impacted by the project area to begin early engagement for the real estate acquisition process, stakeholder intake; nurture relationships





Solutions that move you

49

CEOP Elements

Business Resources

- Business Resource Task Force
- Marketing Campaigns
- Business to Business Mentorship
- Technical Resources
- Small Business Loans
- Partnerships with Institutions and Organizations



CEOP Elements

On the Radar Tracking Non-VTA projects

- Events, public art, space activation
- Placemaking

- Not an official part of the CEOP
- Communications/Messaging
 - Signage
 - Community outreach and education work
- Provide exposure to impacted businesses and increase positive public sentiment around construction.
- Involve city and private sector partners.
- Garner positive press coverage for project.



Solutions that move you

51

How will the Community Working Groups Engage?

...by providing high-level feedback on these parts of the CEOP in 2018:

April: General Outreach + Stakeholder Engagement: Part A

June: Saturation Campaign Vetting (Post-ROD) **September:** Business Resource Plan: Part A/B

November: General Outreach + Stakeholder Engagement: Part B



CWG Input:

General Outreach

CEOP Part A

Highlights:

February – Ongoing: Publicize major milestones: Record of Decision, Environmental Clearance, Groundbreaking, etc

April - Ongoing: General Information Collateral: Station Areas,

Benefits, Real Estate Processes

April – Ongoing: Establish regular communications schedule: quarterly newsletters, monthly e-blast newsletters; monthly video updates

July – August: Establish Field Office Downtown October – Ongoing: Signage and Wayfinding



Solutions that move you

53

CWG Input:

Stakeholder Engagement

CEOP Part A

Highlights:

April – Ongoing: Stakeholder Intake Process

June – Ongoing: "Road Show" – back out into the community to

update on project timeline, delivery schedule

June - Ongoing: Initiate BART Brown Bag Lunches: June,

August, September, October

June - Ongoing: Regular Downtown Office Hours at VTA

Customer Service Center



Stakeholder Intake Launched April 2018:

- Early cultivation of stakeholders along the alignment.
- Elements include outreach via traditional mail, social media, and door to door outreach over 2018.
- Stakeholders will begin to receive general project news and information via e-newsletter in addition.
- Future construction outreach communications established via early outreach.

Business Intake Launches September 2018:

• Business surveys to include:

Hours of operation
Loading zones
Customer traffic
Parking
Trash pickup

www.vta.org/phase2info

VTA's BART Silicon Valley Phase II is Coming!

Help us be a good neighbor...and keep you informed!
Sign up for upcoming news, notifications, and project information in general.
www.vta.org/phase2info

Ayúdenos a ser buenos vecinos para usted...
Y permitanos mantenerio informado. Registrese
para recibir novedades, notificaciones e
información general sobre el proyecto.
www.vd.org/inforese/forc

充分的信息!請註冊訂開以獲得找們的最新動 類,通知和一般哪日直訊。 www.vfa.org/phase2info Tulungan ninyo kaming maging mabuling kapwa. At para namin kayo mabigyan ng impormasyon! Lumagda para a mga bagong balita, abiao, at impormasyon tungkol sa proyekto sa pangkalahatan.

Chúng tôi muốn trở thành bạn tốt...Hây hỗ trợ và theo dỗi đầy đủ thông tin! Đảng kỳ nhận tin tức, thông bao và thông tin tổng thể sắp tới về dự án. www.vta.org/phase2infowds

최선 정보를 알려드리고... 혹은 이웃이 되어드릴 수 있도록 도와주세요! 통통하셔서 새로운 소식, 공지, 프로젝트 칠만 정보를 받아보시기 바랍니다. www.vfa.org/phase2fafo



VTA's Community Engagement Team (408) 321-7575 | vtabart@vta.org | TTY (408) 321-2330 | vta.org/bart



Solutions that move you

--

Questions?



28

Transit Oriented Development (TOD) Strategy & Access Planning Studies Update

Dennis Kearney, VTA



Solutions that move you

TOD Corridor Strategies and Access Planning

Land Use (TOD) Strategy

- Framework to guide future development
- Detailed implementation plan to catalyze TOD

Access Planning

- Multimodal access planning around stations
- Designed to meet needs of future TOD

Alum Rock/28th
Street Station

Downtown San
Jose Station

Diridon Station
(Separate Effort)

Santa Clara
Station

Kick-off: January 2018

Estimated Completion: Spring 2019



29

Planning Areas Along BART Phase II Alignment



TOD Corridor Strategies and Access Planning Study

What Makes the TOD/Access Study Different?

- Building Upon Existing Land Use Plans and Policies
 - Station Area Plans
 - Priority Development Area (PDA) Plans
 - City General and Specific Plans
- Develop a Strategy for Implementation and Provide a Roadmap for "How to Get There"
 - Develop specific recommendations to enhance access to the stations and TODs
 - Develop *feasible and implementable* land use strategies and financing tools



CWG Engagement with TOD/Access Study

Role of CWGs and the TOD/Access Study:

- Participate in TOD/Access Study workshops
- Provide input on approach/elements for upcoming tasks and technical work via the workshops
- Represent public interests via your networks
- Encourage public engagement



Solutions that move you

31

Study Timeline and Work Plan Elements

Background Conditions

Jan.-May

- Define Study Area Boundaries
- Identify Existing Opportunity Sites
- Evaluate Existing Parking Supply & Demand
- Identify Existing Affordable Housing
- GIS Mapping of Existing and Planned Networks

We Are Here

Corridor Opportunities & Constraints

Mar.-Sept.

- Determine Growth Projections for Study Area
- Determine Development Capacity
- Identify TOD Potential and Barriers to TOD
- Identify Potential for Land Use & Zoning Modifications
- Gaps in Access Network; Transportation Capacity Constraints

Implementation Strategies & Tools

Oct.-Mar. 2019

- Strategies for Creating a Market for TOD
- TOD Guidelines for public & private space improvements
- Funding and Implementation Strategies
- Visual Renderings with TOD Opportunities/Options



Background Conditions: Access

- Assess Existing and Planned Transportation Networks
- Develop Station Maps:
 - Bicycle
 - Pedestrian
 - Bus and rail
 - > Roadway
- Parking Supply and Utilization Analysis
- Review of Forecasted Ridership & Station Area Activity













63



EXISTING & PLANNED BICYCLE NETWORK





EXISTING TRANSIT NETWORK












Solutions that move you

35

Background Conditions: Land Use (TOD)

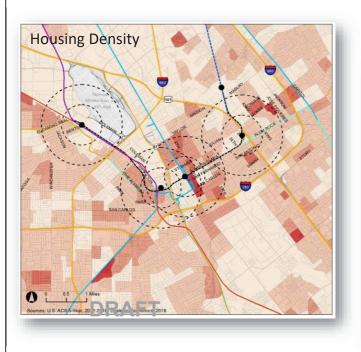
TOD-Related Work

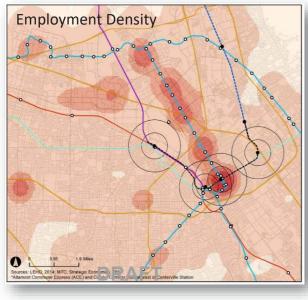
- Review of Previous Efforts:
 - Community Plans
 - General Plans
 - Specific Plans
- Review Best Practice Parking Policies for TOD
- Review Affordable Housing Supply and Relevant City Policies
- Identify Existing TOD Opportunity Sites
- Analyze Existing Infrastructure and Systems Capacity





Development Density







Solutions that move you 67

TOD Opportunity Sites Non-Developed Parcels Under-Developed Parcels DRAFT





Topics for June CWG

- Background Conditions Report (Completed end of May)
- Corridor Opportunities and Constraints
 - Evaluation of Trends and Future Market Potential
 - Station Access Requirements
 - Affordable Housing
 - Development of Growth Projections
 - Development Capacity at Opportunity Sites



Solutions that move you

59

Next Steps:


TOD/Access Study

Future Workshops

- September TOD Opportunities and Constraints
- November TOD Strategies and Guidelines
- April 2019 Final Report, Next Steps



Up Next:



- Stretch Break/Room Reset 10 min.
- Perkins + Will Team Presentation 15 min.
- Hands-On TOD/Access Study Workshop 20 min.
- Report Out 10 min.
- Close Session



Solutions that move you 71

Questions?



Next Steps

Eileen Goodwin, Facilitator



Next Steps

- Next CWG meeting:
 - Thursday, June 14, 2018~4:00-5:30 PM, Santa Clara Police Department, 601 El Camino Real, SC ~ BYOB
 - · Phase I Update
 - Phase II Update
 - San Jose Diridon Integrated Station Concept Plan
 - Transit Oriented Development Strategy & Access Planning Studies Update
 - Construction Education & Outreach Plan
 - FTA New Starts Program
 - VTA's Process for Station Naming
- **Action Items**

