Appendix D

Station Designs

(Berryessa Extension Project and Silicon Valley Rapid Transit Project Alternatives)

Appendix D

INDEX OF DRAWINGS

NO.	TITLE	NO.	TITLE	NO.	TITLE
BEP Alternative		SVRTP Alternative		D-23	Alum Rock Station Area Conceptual Site
D-1	Milpitas Station Area Conceptual Site Plan Footprint	D-12	Milpitas Station Area Conceptual Site Plan Footprint	D-24	Plan Footprint Alum Rock Station Conceptual Site Plan
D-2	Milpitas Station West Bus Transit Center Option Conceptual Site Plan	D-13	Milpitas Station West Bus Transit Center Option Conceptual Site Plan	D-25	Alum Rock Station Conceptual Longitudinal Section A-A Looking West
D-3	Milpitas Station East Bus Transit Center Option Conceptual Site Plan	D-14	Milpitas Station East Bus Transit Center Option Conceptual Site Plan	D-26	Downtown San Jose Station Area Conceptual Site Plan Footprint
D-4	Milpitas Station West Bus Transit Center Option Conceptual Transverse Section	D-15	Milpitas Station West Bus Transit Center Option Conceptual Transverse	D-27	Downtown San Jose Station Conceptual Site Plan
D-5	A-A Looking North Milpitas Station East Bus Transit Center	D-16	Section A-A Looking North Milpitas Station East Bus Transit Center	D-28	Downtown San Jose Station Conceptual Longitudinal Section A-A Looking South
	Option Conceptual Transverse Section A-A Looking North		Option Conceptual Transverse Section A-A Looking North	D-29	Diridon/Arena Station Area Conceptual Site Plan Footprint
D-6	Berryessa Station North Option Conceptual Site Plan Footprint	D-17	Berryessa Station North Option Area Conceptual Site Plan Footprint	D-30	Diridon/Arena Station Conceptual Site Plan
D-7	Berryessa Station North Option Conceptual Site Plan	D-18	Berryessa Station North Option Conceptual Site Plan	D-31	Diridon/Arena Station Conceptual Longitudinal Section A-A Looking South
D-8	Berryessa Station North Option Conceptual Transverse Section A-A Looking South	D-19	Berryessa Station North Option Conceptual Transverse Section A-A Looking South	D-32	Santa Clara Station Area Conceptual Site Plan Footprint
D-9	Berryessa Station South Option Area	D-20	Berryessa Station South Option Area	D-33	Santa Clara Station Conceptual Site Plan
	Conceptual Site Plan Footprint		Conceptual Site Plan Footprint	D-34	Santa Clara Station Conceptual Transverse Section A-A Looking North
D-10	Berryessa Station South Option Conceptual Site Plan	D-21	Berryessa Station South Option Conceptual Site Plan		
D-11	Berryessa Station South Option Conceptual Transverse Section A-A Looking South	D-22	Berryessa Station South Option Conceptual Transverse Section A-A Looking South		
				1	

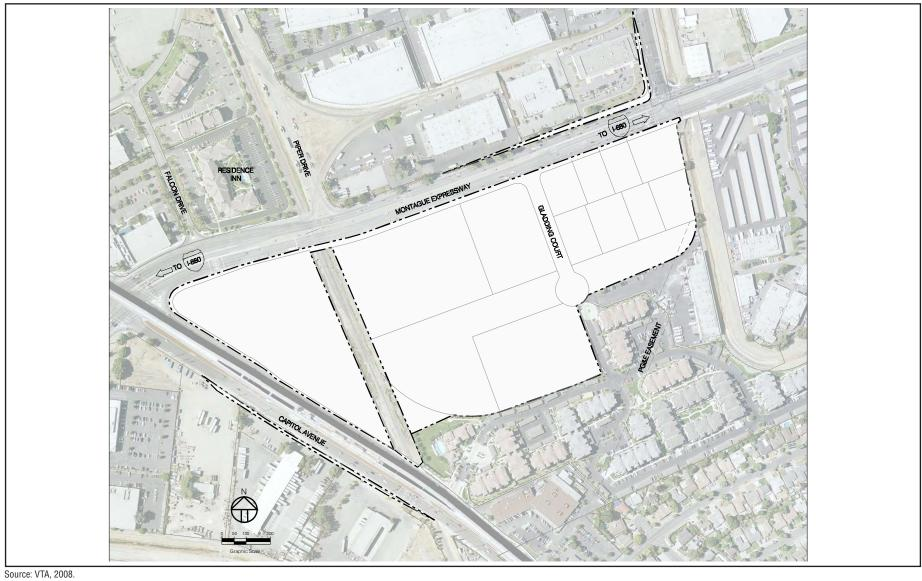


Figure D-1: Milpitas Station Area Conceptual Site Plan Footprint **BEP Alternative**

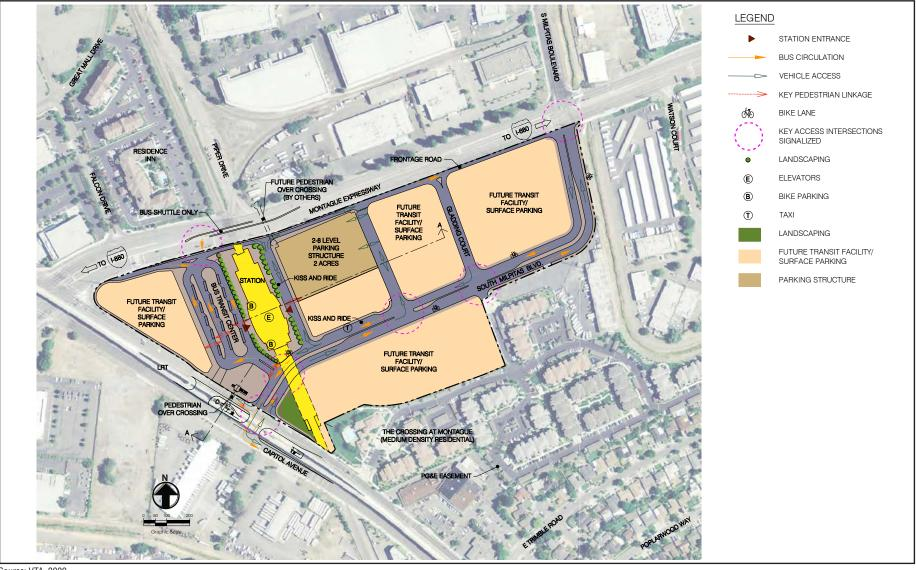


Figure D-2: Milpitas Station West Bus Transit Center Option Conceptual Site Plan BEP Alternative

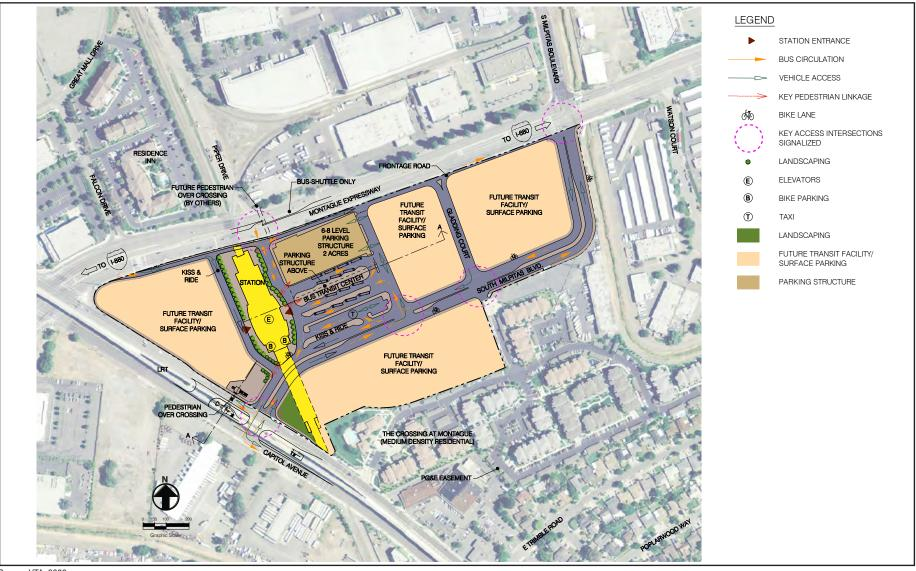


Figure D-3: Milpitas Station East Bus Transit Center Option Conceptual Site Plan BEP Alternative

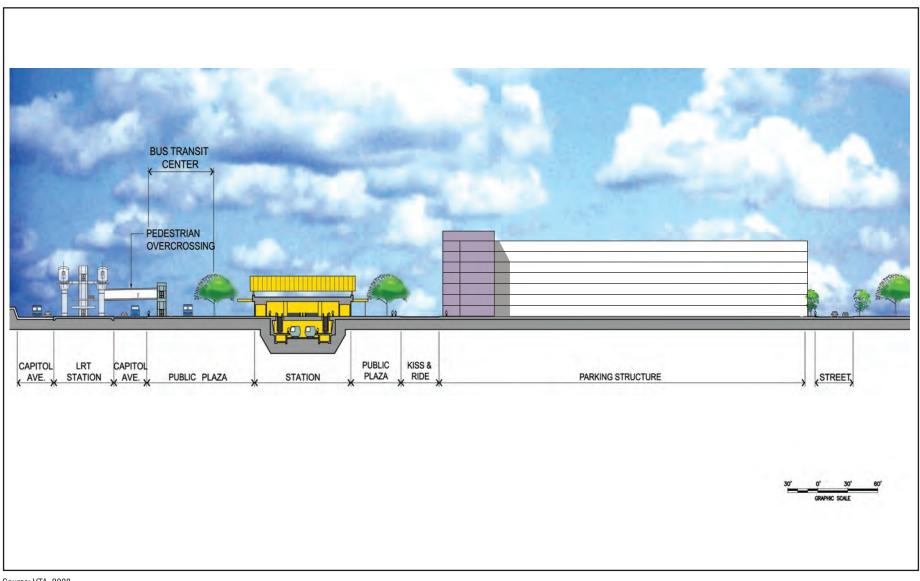


Figure D-4: Milpitas Station West Bus Transit Center Option Conceptual Transverse Section A-A Looking North **BEP Alternative**




Figure D-5: Milpitas Station East Bus Transit Center Option Conceptual Transverse Section A-A Looking North BEP Alternative



Figure D-6: Berryessa Station North Option Conceptual Site Plan Footprint BEP Alternatives

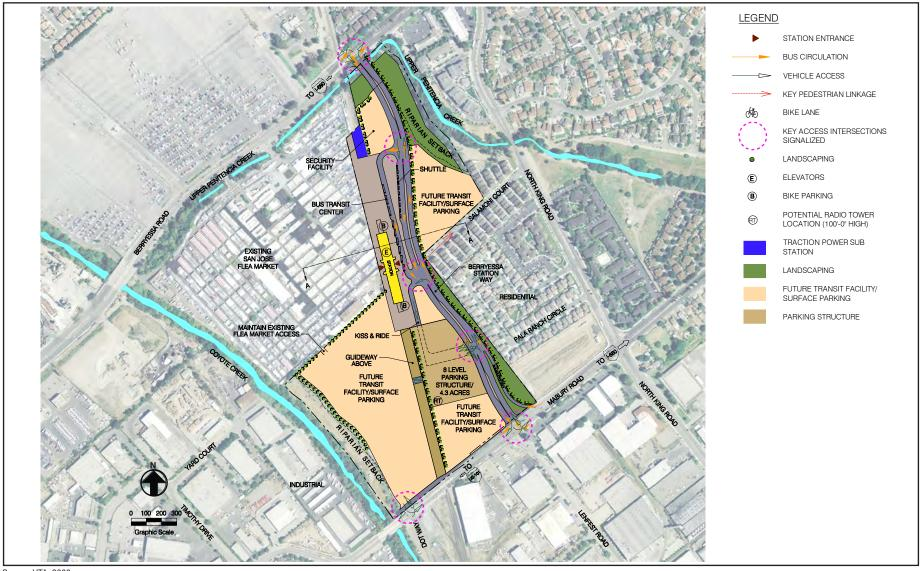


Figure D-7: Berryessa Station North Option Conceptual Site Plan BEP Alternative

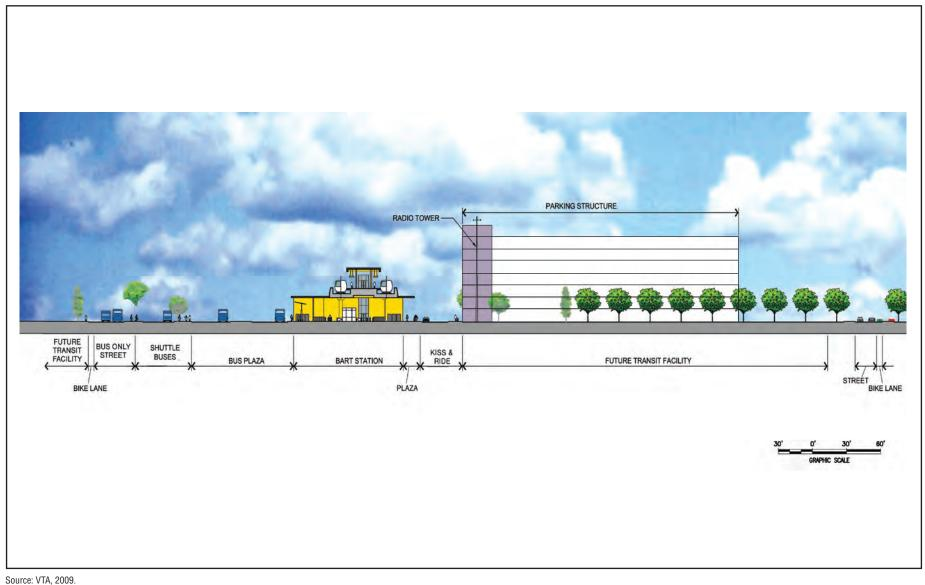


Figure D-8: Berryessa Station North Option Conceptual Transverse Section A-A Looking South **BEP Alternative**



Figure D-9: Berryessa Station South Option Area Conceptual Site Plan Footprint BEP Alternative

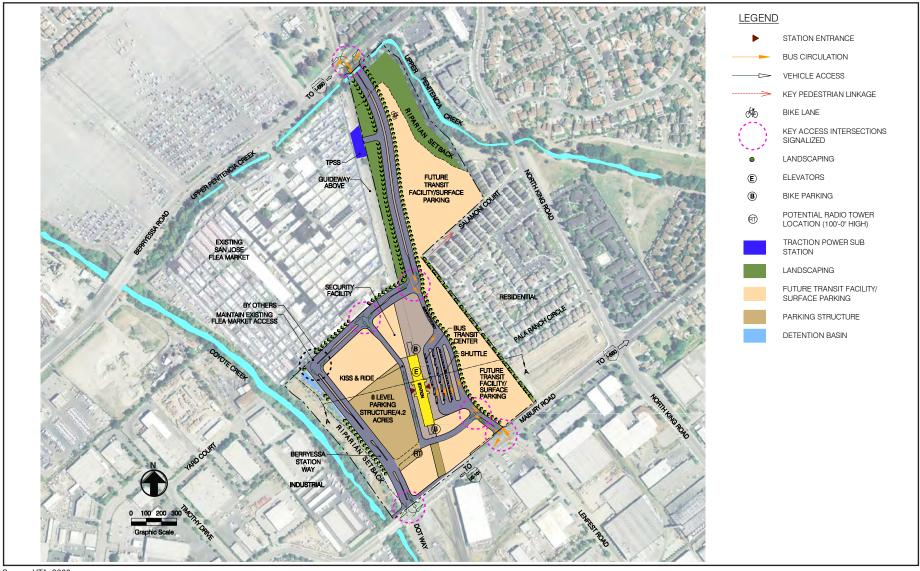


Figure D-10: Berryessa Station South Option Conceptual Site Plan BEP Alternative

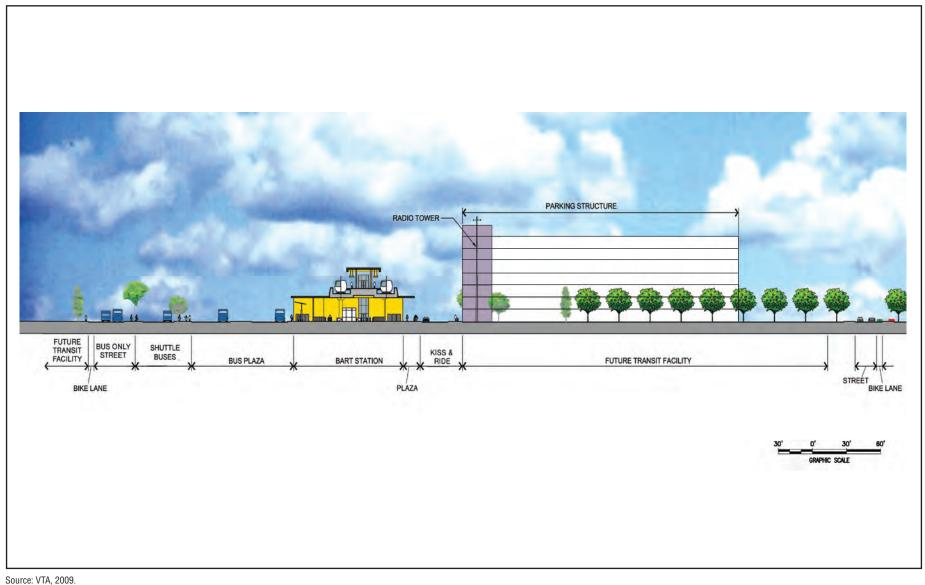


Figure D-11: Berryessa Station South Option Conceptual Transverse Section A-A Looking South **BEP Alternative**

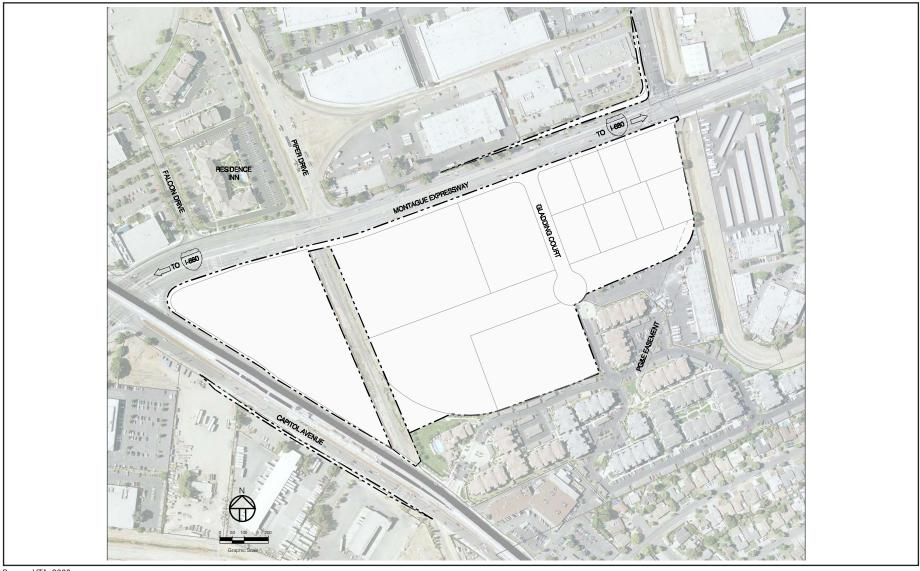


Figure D-12: Milpitas Station Area Conceptual Site Plan Footprint SVRTP Alternative

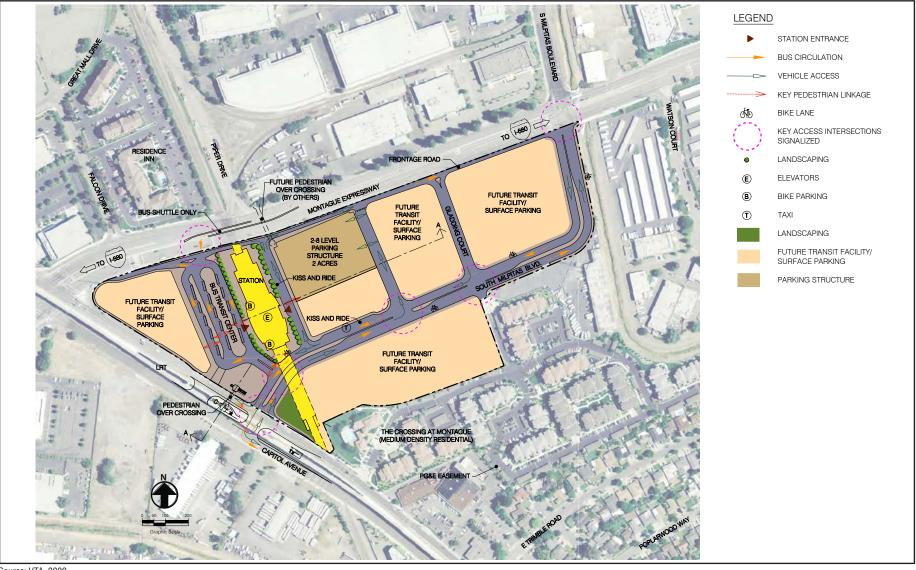


Figure D-13: Milpitas Station West Bus Transit Center Option Conceptual Site Plan SVRTP Alternative

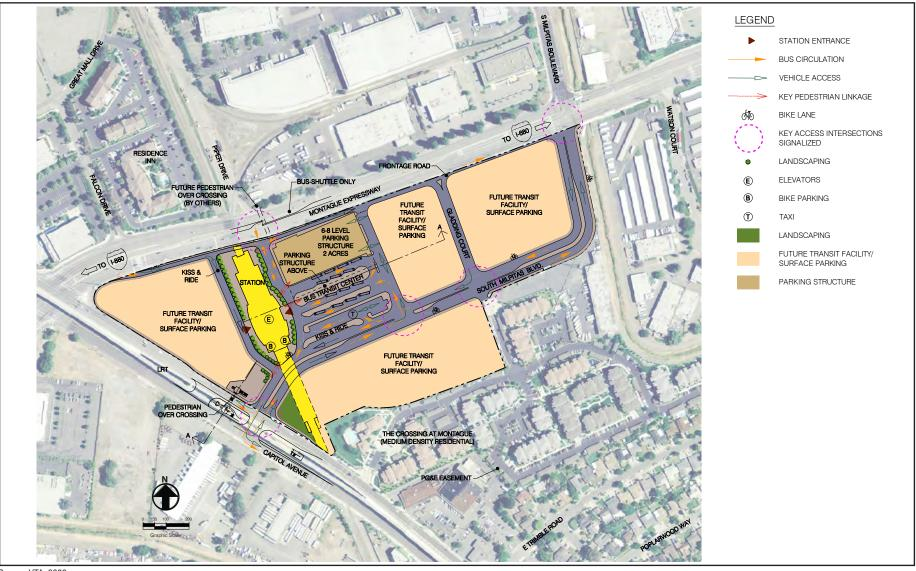


Figure D-14: Milpitas Station East Bus Transit Center Option Conceptual Site Plan SVRTP Alternative




Figure D-15: Milpitas Station West Bus Transit Center Option Conceptual Transverse Section A-A Looking North **SVRTP Alternative**




Figure D-16: Milpitas Station East Bus Transit Center Option Conceptual Transverse Section A-A Looking North SVRTP Alternative



Figure D-17: Berryessa Station North Option Conceptual Site Plan Footprint **SVRTP** Alternative

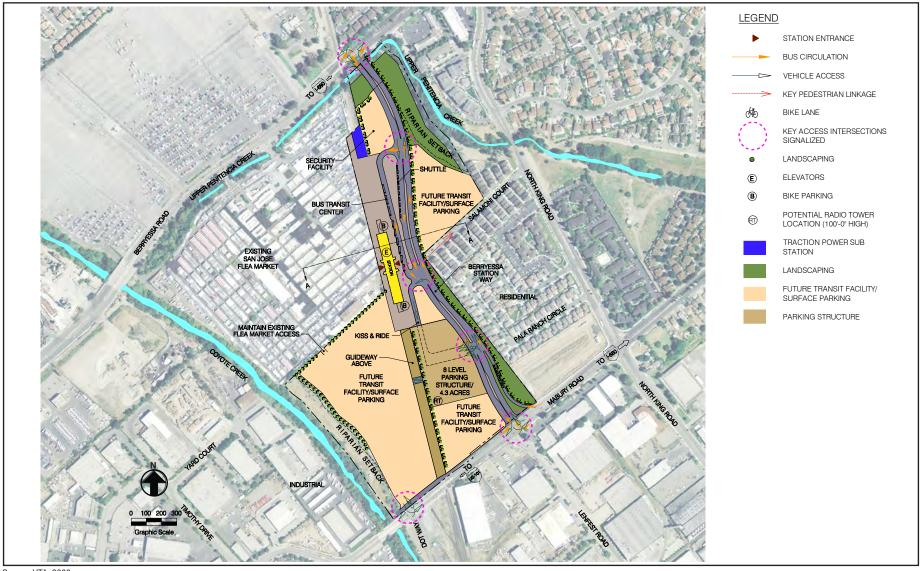


Figure D-18: Berryessa Station North Option Conceptual Site Plan SVRTP Alternative

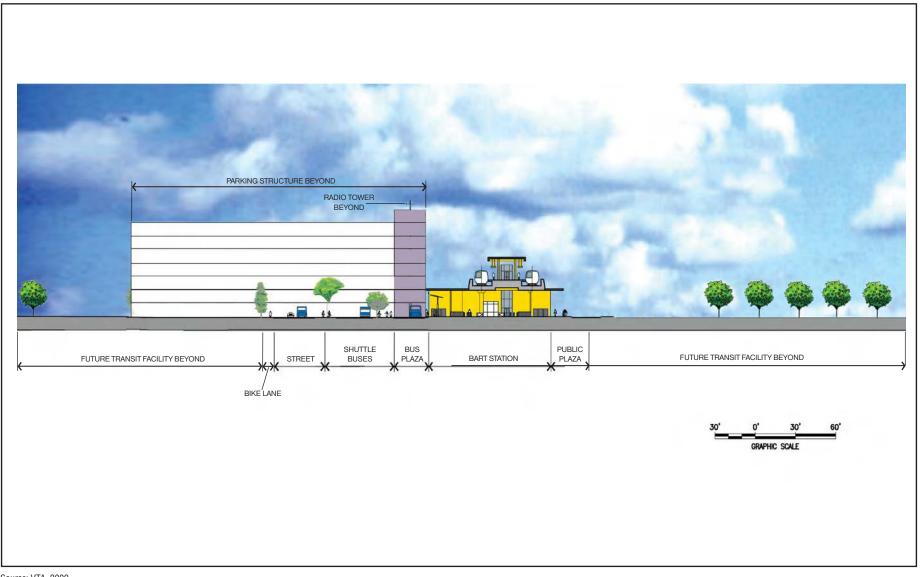


Figure D-19: Berryessa Station North Option Conceptual Transverse Section A-A Looking South (BEP & SVRTP Alternative)



Figure D-20: Berryessa Station South Option Area Conceptual Site Plan Footprint SVRTP Alternative

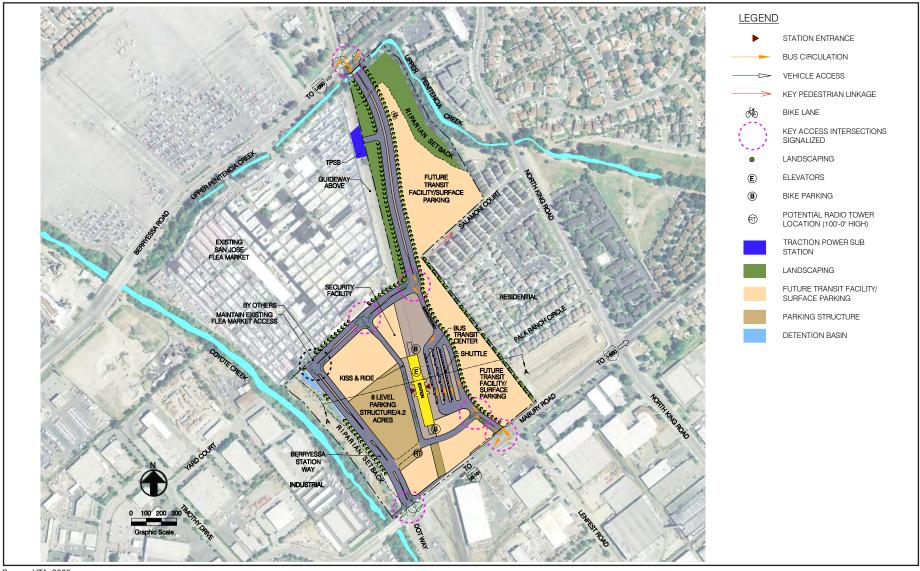


Figure D-21: Berryessa Station South Option Conceptual Site Plan SVRTP Alternative

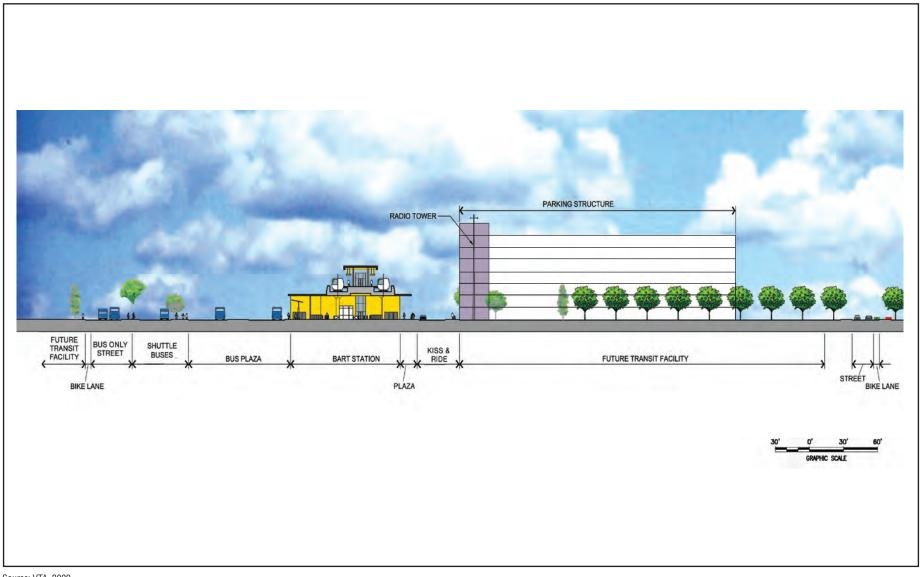


Figure D-22: Berryessa Station South Option Conceptual Transverse Section A-A Looking South **SVRTP Alternative**



Figure D-23: Alum Rock Station Area Conceptual Site Plan Footprint SVRTP Alternative



Figure D-24: Alum Rock Station Conceptual Site Plan **SVRTP Alternative**

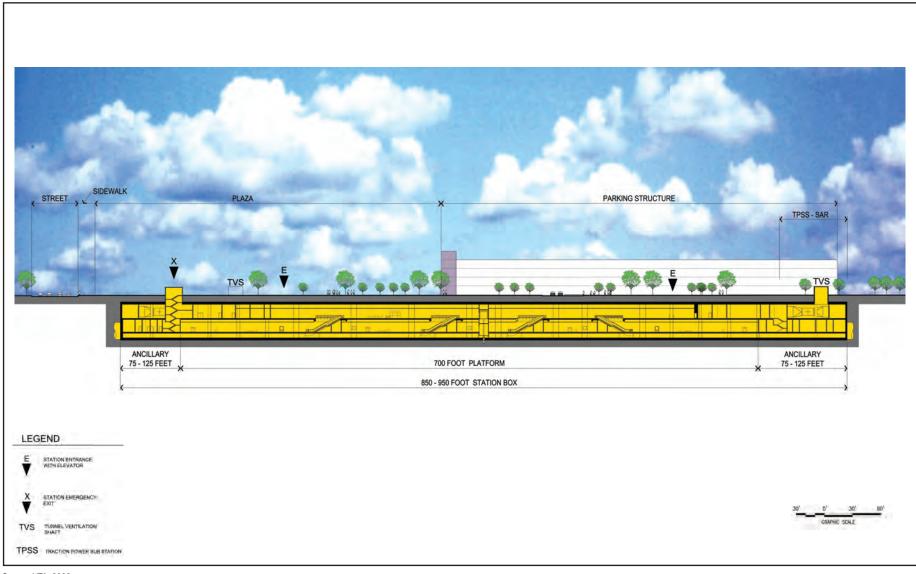


Figure D-25: Alum Rock Station Conceptual Longitudinal Section A-A Looking West SVRTP Alternative

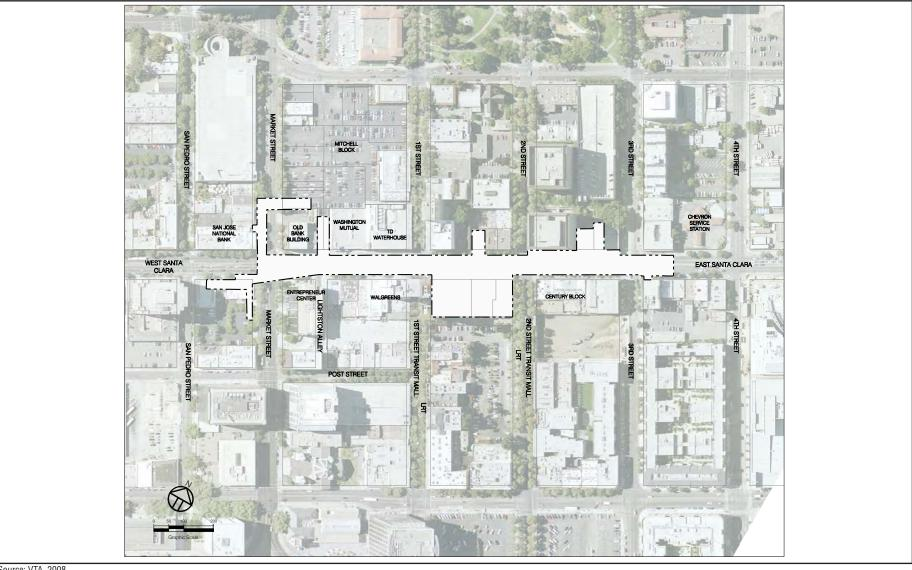


Figure D-26: Downtown San Jose Station Area Conceptual Site Plan Footprint **SVRTP Alternative**

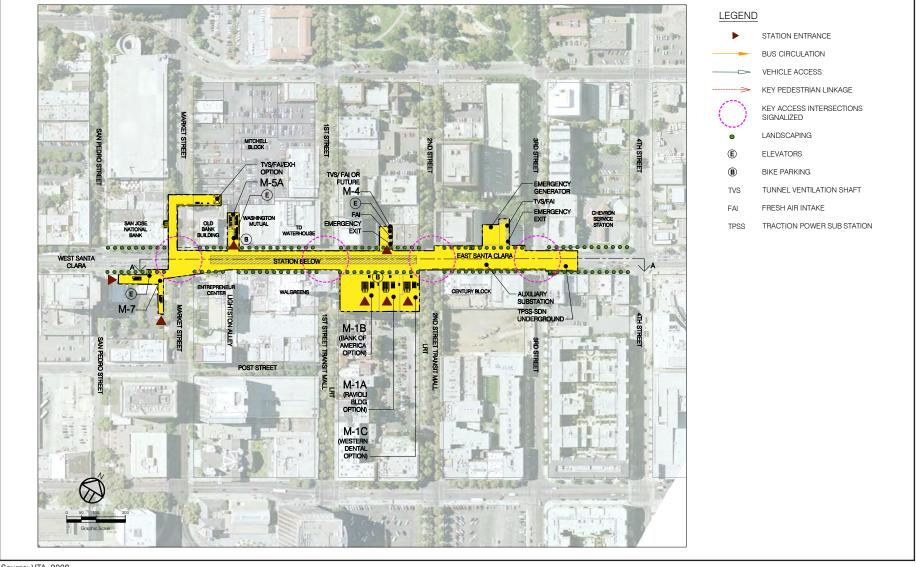


Figure D-27: Downtown San Jose Station Conceptual Site Plan **SVRTP Alternative**




Figure D-28: Downtown San Jose Station Conceptual Longitudinal Section A-A Looking South SVRTP Alternative

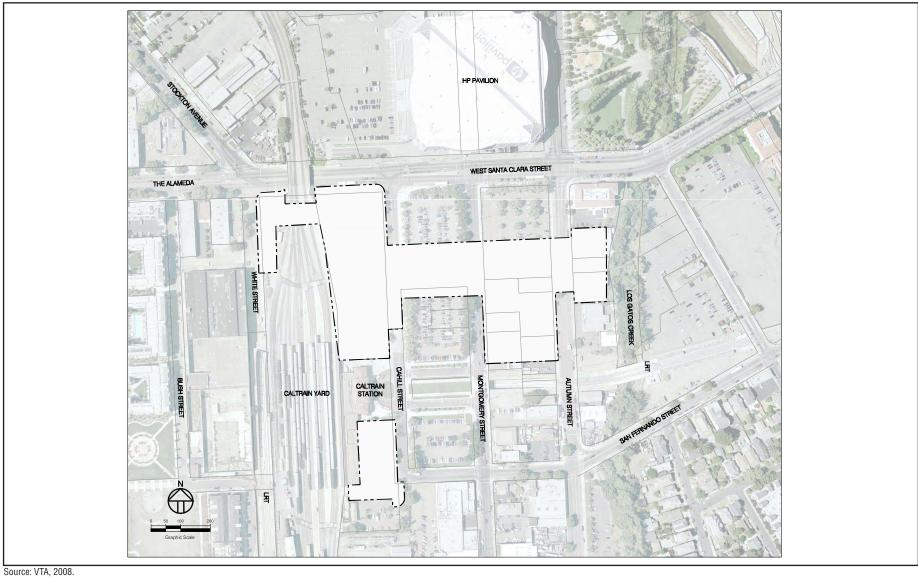


Figure D-29: Diridon/Arena Station Area Conceptual Site Plan Footprint **SVRTP Alternative**

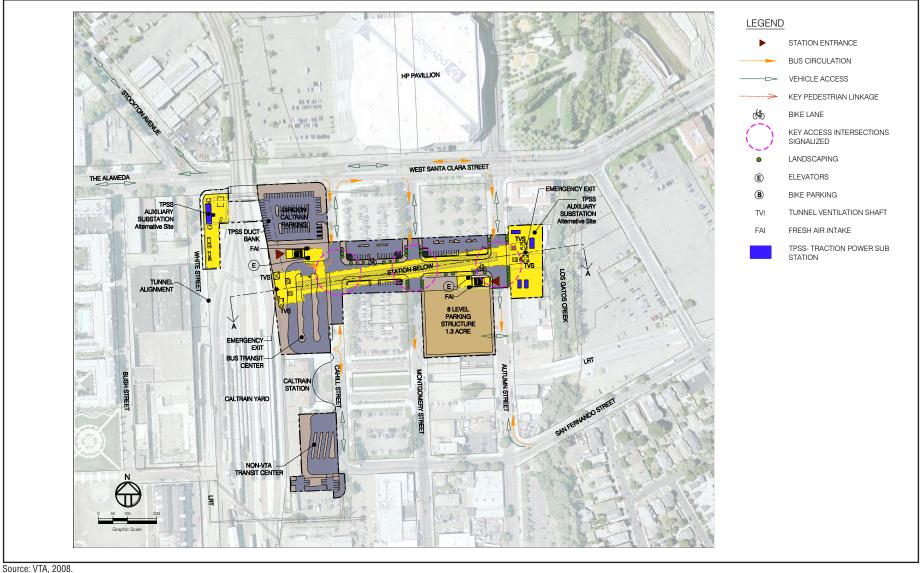


Figure D-30: Diridon/Arena Station Conceptual Site Plan **SVRTP Alternative**




Figure D-31: Diridon/Arena Station Conceptual Longitudinal Section A-A Looking South SVRTP Alternative

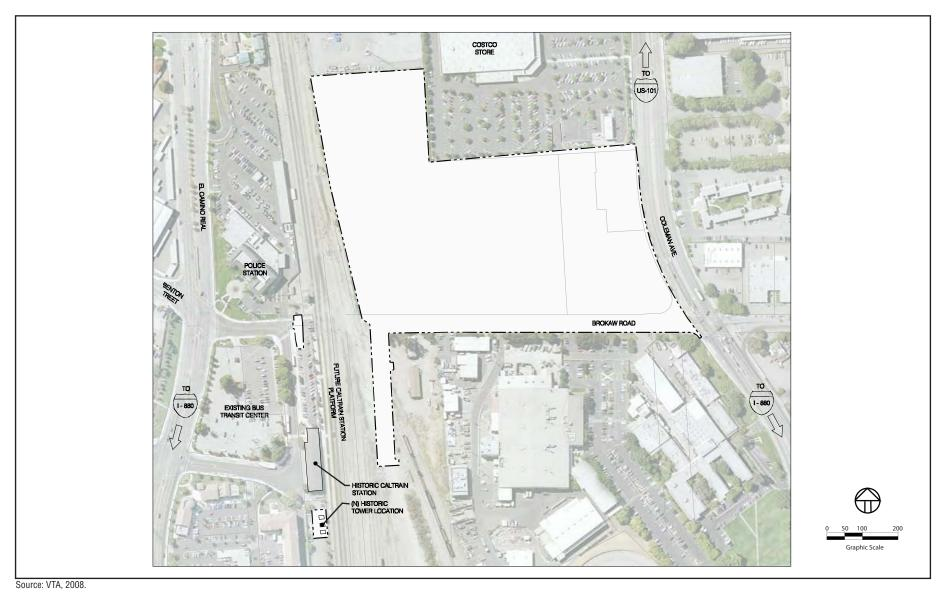


Figure D-32: Santa Clara Station Area Conceptual Site Plan Footprint SVRTP Alternative

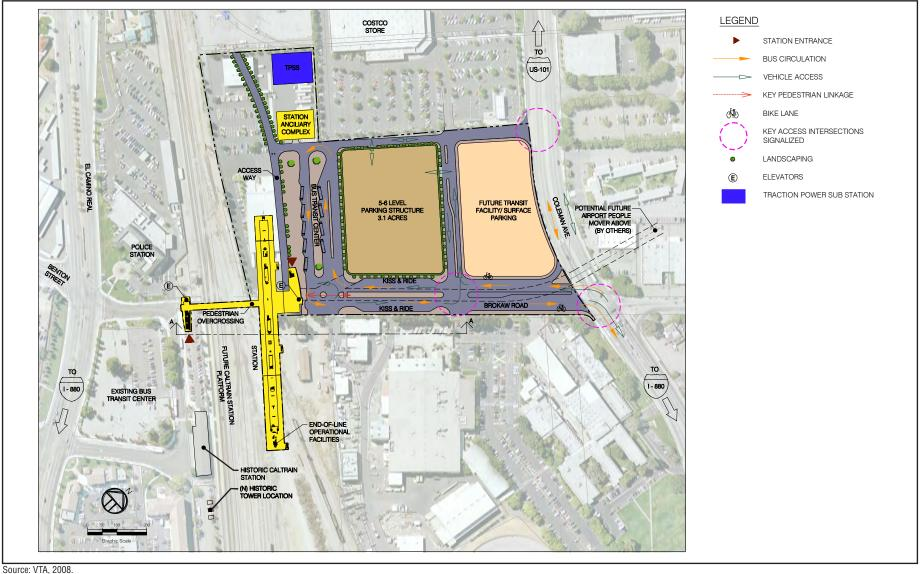


Figure D-33: Santa Clara Station Conceptual Site Plan **SVRTP Alternative**

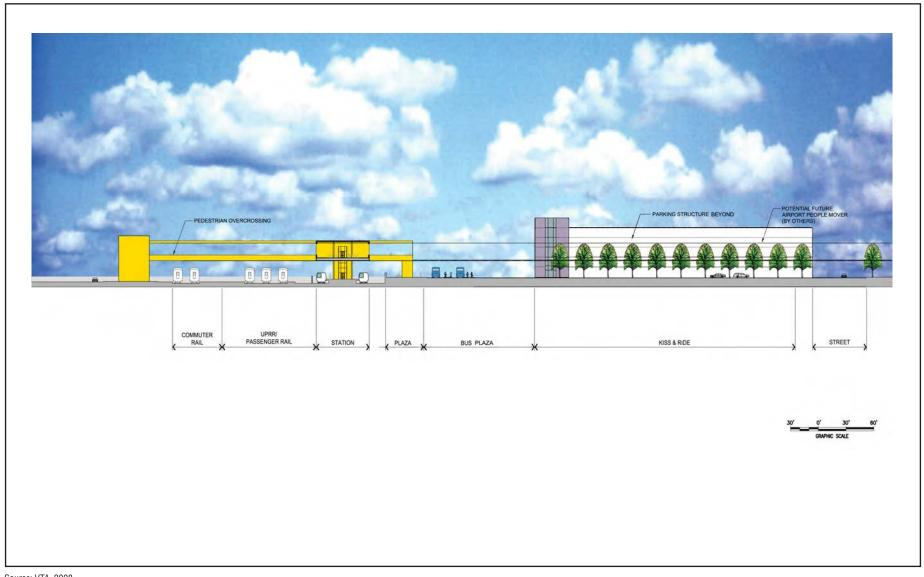


Figure D-34: Santa Clara Station Conceptual Transverse Section A-A Looking North **SVRTP Alternative**