Appendix D
Station Site Plans

Appendix D

INDEX OF DRAWINGS

FIG NO.	TITLE				
D-1	Milpitas Station Area Conceptual Site Plan Footprint				
D-2	Milpitas Station Conceptual Site Plan				
D-3	Milpitas Station Conceptual Transverse Section A-A Looking North				
D-4	Berryessa Station Conceptual Site Plan Footprint				
D-5	Berryessa Station Conceptual Site Plan				
D-6	Berryessa Station Conceptual Transverse Section A-A Looking South				

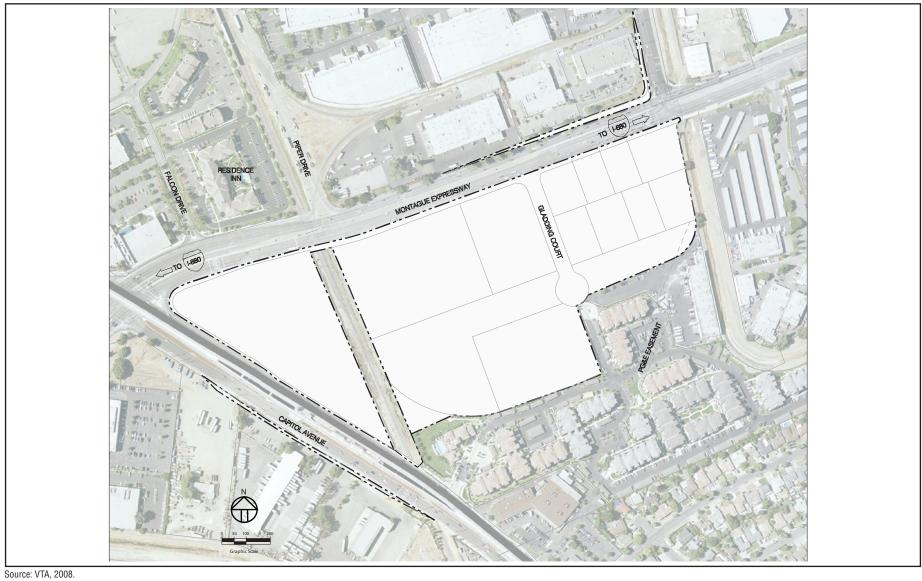


Figure D-1: Milpitas Station Area Conceptual Site Plan Footprint

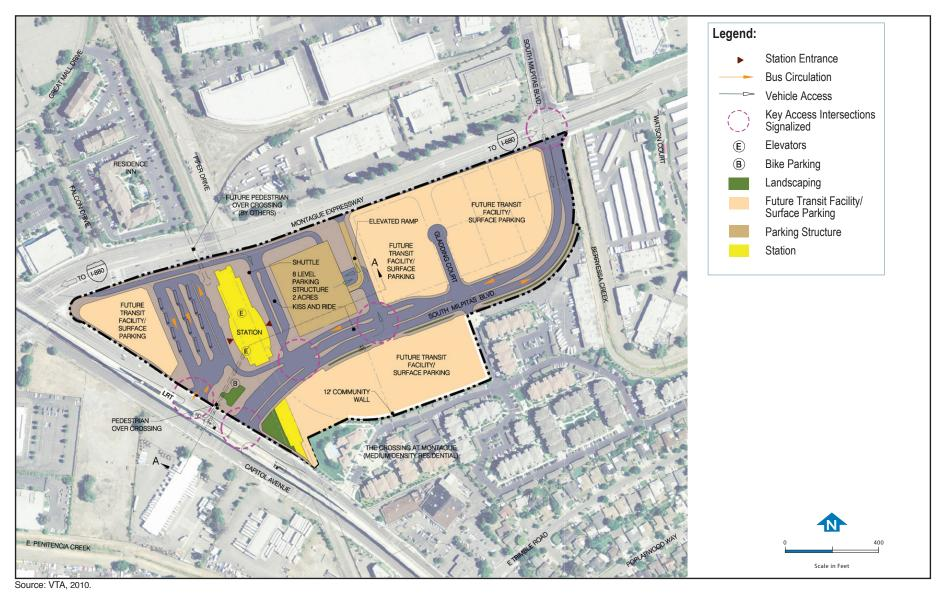
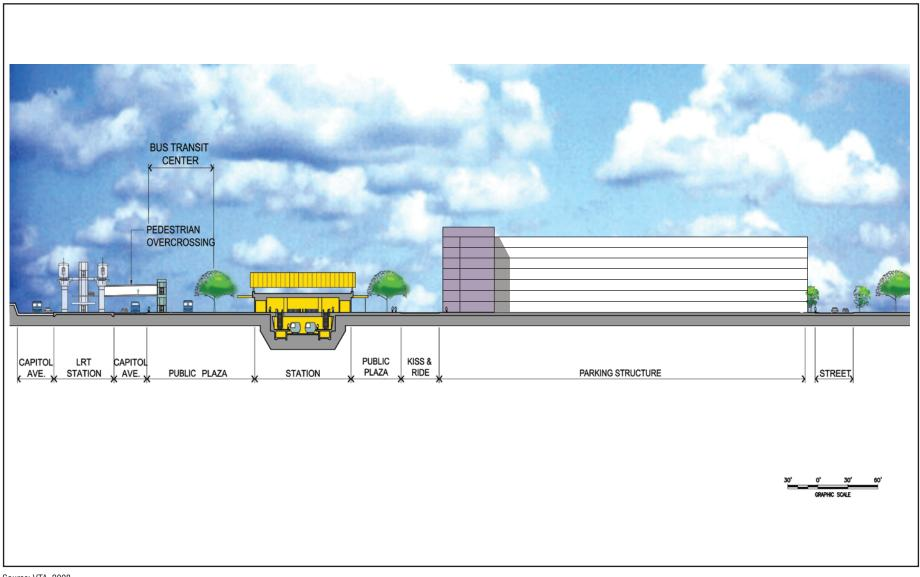
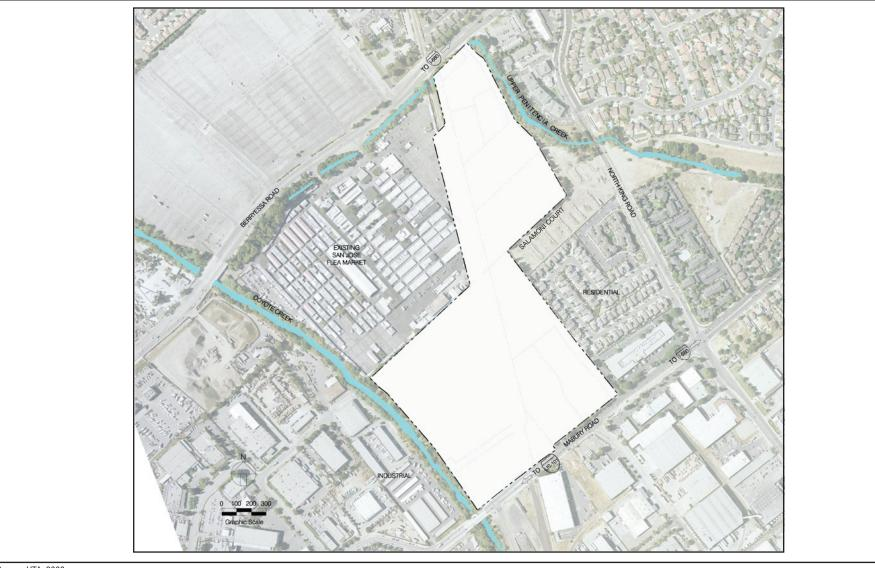


Figure D-2: Milpitas Station Conceptual Site Plan



Source: VTA, 2008.

Figure D-3: Milpitas Station Conceptual Transverse Section A-A Looking North



Source: VTA, 2008.

Figure D-4: Berryessa Station Conceptual Site Plan Footprint

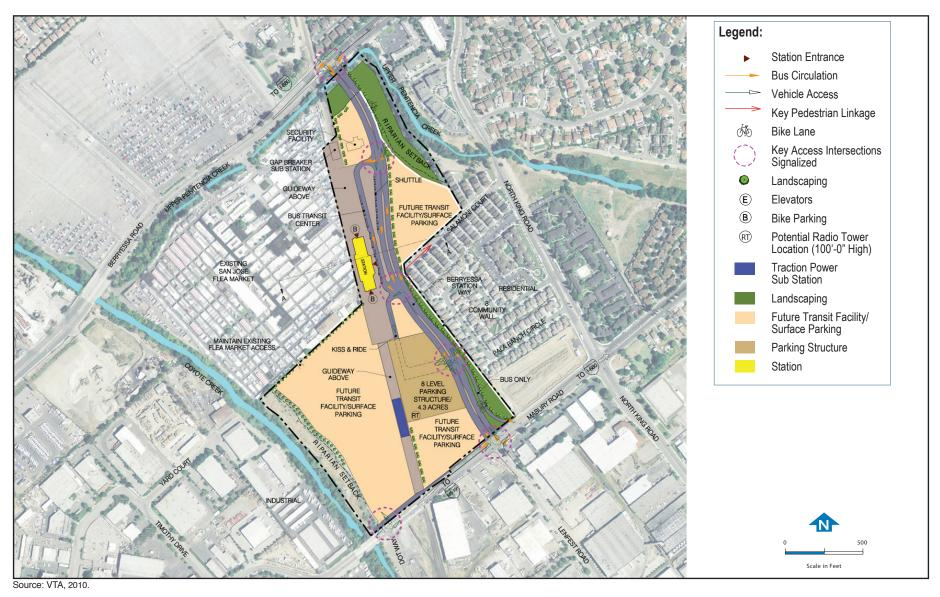
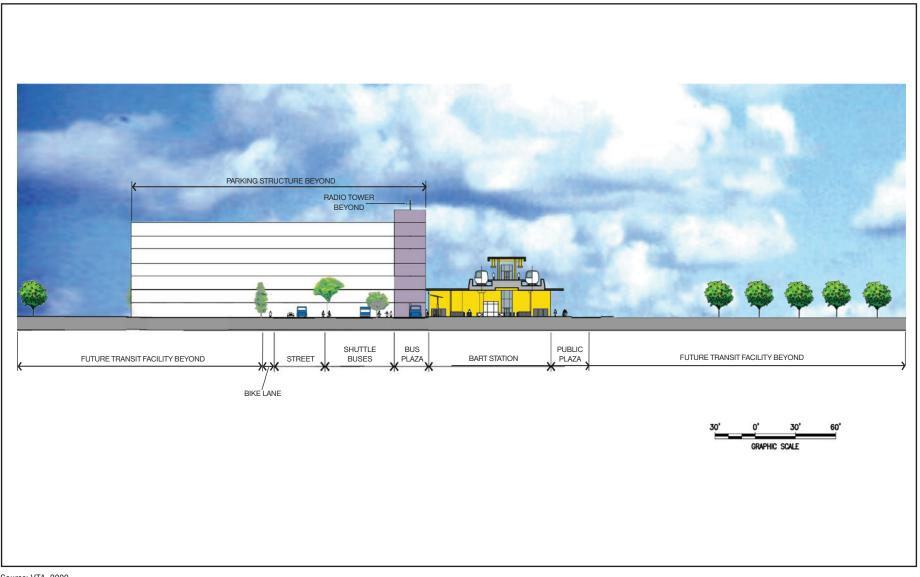


Figure D-5: Berryessa Station Conceptual Site Plan



Source: VTA, 2009.

Figure D-6: Berryessa Station Conceptual Transverse Section A-A Looking South